VEGETATION STRUCTURE, NATURAL REGENERATION AND MANAGEMENT OF PARROHA COMMUNITY FOREST IN RUPANDEHI DISTRICT, NEPAL

Rajendra Acharya* and **Bharat Babu Shrestha****

*Xavier International College, Kathmandu, Nepal. **Central Department of Botany, Tribhuvan University, Kirtipur, Kathmandu, Nepal.

Abstract: Understanding vegetation structure and regeneration in community forests in important for management planning. The present work was done during September to October 2005. The information on forest management practices was collected by Participatory Rural Appraisal (PRA) which included field observation, interviews and focus group discussion. A total of 125 plant species belonging to 55 families with 36 tree species, 50 shrubs and 39 herbs were recorded from the 0.7 ha sampling area. The total tree density and basal area at South-East (SE) facing slope was 595 pl/ha and 29.68 m²/ha, respectively, where Terminalia alata was the most dominant with highest importance value index (IVI). On the other hand, total tree density and basal area was 453 pl/ha and 41.78 m²/ha, respectively, at South-West (SW) facing slope, where Shorea robusta was the most dominant with the highest IVI. Total shrub/sapling density was 4708 pl/ha at SE slope and 4137 pl/ha at SW slope. Similarly, total herb/seedling density was 10.86 pl/m² at SE slope and 9.79 pl/m² at SW slope. The total number of tree species (S) in tree stage was higher at SE slope than at SW slope and the number of species in shrub layer was higher at SE slope than at SW slope. The two slopes had nearly equal number of species in herbaceous layer. Higher species diversity (H) of different lifeforms was found at SW slope. The SW slope had higher species evenness (J) and Simpson's index of dominance (C) for all life forms than at SE slope. High similarity index for all tree, shrub/sapling and herb/seedling layers (63.63%, 84.61% and 77.10% respectively) were found between two sites. Alpha (α) diversity for shrub layer was higher at SE slope whereas beta (β) diversity for tree layer was higher at SW slope than at SE slope. Regeneration of Shorea robusta and Terminalia alata was continuous because density increased from tree, sapling to seedlings with a typical reverse J shaped size class diagram at both slope. But regeneration of S. robusta at SW slope was sporadic. The reccurence of forest fire during summer season has appeared as a major problem for the management of forest. The active participation of the local people in forest conservation activities can be effective for sustainable management of forest.

Keywords: Community forestry; Vegetation; Regeneration; Size class diagram; Shorea robusta; Terminalia alata.

INTRODUCTION

Presently dense tropical forests in Terai region has been destroyed due to population growth, migration of people from hills to Terai and encroachment of forest area for settlement and cultivated land. The pressure on forest is increasing with the growing demand for forest products and for various commercial activities. In Nepal, forests provide about 42% of fodder supply to livestock and it is predicted that there will a deficit in the available total digestible nutrients (TDNs) by the year 2010 (MoPE, 2004). It plays a major role (80%) in the energy supply of Nepal and its consumption is increasing by 2.0% per annum (Shrestha, 2000). Community forestry is a major forest management program implemented by the government of Nepal and is regarded as the most

successful (NPC 2001, NIghtiang 2002, Acharya 2003) in forest and biodiversity conservation. It has now become an integral part for managing natural resources through the active involvement of local people (GoN, 2007). In Nepal, giving right of management of forest to user groups can be a more viable way than any other types of management in forestry (Metz, 1991). Community forest management invariably leads to reduced level of grazing within the forest, reduced incidence of fire and of wildlife poaching (Sigdel, 2004); these are likely to lead to increased biodiversity. It has been well documented that after the initiation of CF programme, most of the handed over forest have been well protected and managed properly leading to a significant improvement in the condition of the forests (GoN, 2007). Natural regeneration is the process of regrowing or reproduction of plants through their juvenile. It

Author for Correspondence: Bharat Babu Shrestha, Central Department of Botany, Tribhuvan University, Kirtipur, Kathmandu, Nepal. Email: bb.shrestha@cdbtu.edu.np

is important not only for the reproductive role but also for ensuring the replacement of any member of a community that dies off after completing life cycle (Fatubarin, 1987). Population structure of a species in a forest can convey its regeneration behavior particularly the reproductive strategy (Singh and Singh, 1992). Population structure characterized by the presence of sufficient population of seedlings, saplings and young trees indicate a successful regeneration of forest species (Saxena and Singh, 1984).

Regeneration pattern determines the species composition and stability in the future. Although natural regeneration is very slow process, it is important process to maintain the stable age structure in the species of plant in a community). Undisturbed old growth forests with sustainable regeneration found to have a reverse J shaped size class distribution is the characteristic (West et al., 1981). A bell shaped size class distribution has been attributed to disturbed forest, where regeneration is hampered (Saxena et al., 1984). The systematic documentation of biological resources and their status may help in the sustainable management of community forest. Therefore we conducted present ecological research: (i) to document the quantitative community characters of the forest. (ii) to study the natural regeneration of dominant and (iii) assess the existing forest co-dominant species and management practices

MATERIALS AND METHODS

Study Area

Parroha VDC is located in Rupandehi district which lies between 27°20' to 27°45' N latitude, 83°10' to 83°30' E longitude. It is a part of terai region of Nepal and covers a total area of 73196.1 hectare sq. of which about 73% is agricultural land, urban areas and roads, 23% forest and remaining 4% water resources (Anonymous, 2007). Present research was conducted in Parroh community forest of Parroh VDC with an area of 633ha with 1267 households (HH) and 8849 members are involved as forest user groups (FUGs). Majority of study area comprises south facing slope with several micro aspect ranging from South-East to South-West. Two sites (SE slope: South-East facing slope and SW slope: South-West facing slope) lying between 250 and 550 m asl were selected for the present study. Ghamaha khola, a perennial river, passes through mid of two slopes. For management purposes the Parroha Community Forest has been divided into three blocks. Present study was carried out mainly in Rani block (SE slope) and Kapase block (SW slope) of PCF separated by a Ghamaha Khola. The forest is mainly dominated by hill sal (Shorea robusta) forest with sal as a dominant tree species. Other associated species are Saj (Terminalia alata), Banjhi (Anogeissus latifolia), Pyari (Buchanania latifolia). The climate of the study area is typically tropical, dominated by South east monsoon. A hot climate generally prevails throughout the years except in the short winter. The temperature ranges from an average of 7° Cin winter to an average of 45° C in summer. The soil was sandy loam and acidic in nature.

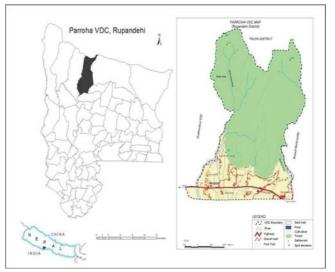


Figure 1: map of the study area

Forest Sampling

In view of the heterogenous landscape, we choose to use relatively small quadrats of 10 m \times 10 m. In each site three parallel transects were visually defined from 250 to 550 m asl. Each transect was divided into four elevation bands at the interval of 100 m elevation increment. In each elevation band of each transect three quadrats $(10 \text{ m} \times 10 \text{ m})$ were sampled for trees. Among these three quadrats one lied along the transect line and two on either sides at a distance of 40 to 100 m. Therefore altogether 36 quadrats were sampled for trees in each site, with twelve quadrates in each elevation band. In each quadrat, individual trees (diameter at breast height (dbh) e"10cm) of each species were counted and dbh of each individual was measured. Canopy cover of each plot was estimated by visual estimation from the centre of each plot. Each quadrat for trees was divided into four quarters (5 m \times 5 m each) and two of them lying diagonally were randomly selected for sampling shrub layer (sapling (dbh<10 cm and >2.5 cm and height > 30 cm) and shrub species) (Sundrival and Sharma, 1996). Number of individuals of each species of shrubs and saplings within the quadrate were recorded and canopy cover of each species of shrubs and saplings was visually estimated. A sub-quadrat $(1 \text{ m} \times 1 \text{ m})$ was sampled for herbs and seedlings (dbh 0, height < 30 cm) were laid down in four corners of the 10 m \times 10. In each sub-quadrat number of individuals and coverage of each species of herbs and seedling were recorded. Therefore the number of sampling plots for tree was 36, for shrub 72 and that for herbs was 144 at each site. We identified plants $10 \text{ m} \times 10 \text{ m}$ with the help of standard references (Stainton, 1997 and Polunin & Stainton, 20000) and with cross checking the specimens deposited at Tribhuvan University Central Herbarium (TUCH), Kirtipur.We calculated density (ha^{-1}), frequency (%), (basal area (m^2 . ha^{-1}) (of trees), coverage (%) (of herb, seedlings & saplings), as well as their relative values and importance value index (IVI) following Zobel et al. (1987). Tree density and dbh classes (10-20, 20-30, 30-40 cm, etc.) of Shorea robusta and Terminalia alata were used to develop a size class distribution diagram. Simpson's index of dominance (C) was calculated following

		S			J			С			Н	
Slope	Tree	Shrub	Herb									
	Layer											
SE	23	66	42	0.65	0.64	0.60	0.20	0.10	0.14	2.04	2.71	2.27
SW	21	64	41	0.68	0.69	0.66	0.19	0.07	0.12	2.10	2.89	2.48

Table 1: Number of species (S), Species Evenness (J), Simpson's Index of Dominance (C) and Shannon-Weiner Index of species Diversity (H) for tree, shrub/sapling and herbs/seedling layer.

 Table 2: á and â diversity of Tree, Shrub and Herb layers at two sites

		α diversity			β diversity	
Slope	Tree Layer sp/100m ²	Shrub Layer sp/25m ²	Herb Layer sp/m ²	Tree Layer	Shrub Layer	Herb Layer
SE	3.25	6.09	4.08	2.19	1.83	1.66
SW	3.13	5.91	3.89	2.10	1.88	1.50

Simpson (1949) and diversity index (H) was calculated following Magurran (2004). Similarly species evenness (J) following Magurran (2004), alpha (á) and beta (â) diversity was calculated following Whittaker (1972). We collectrd field data during September to October 2005. The information on forest management was based on Participatory Rural Appraisal (PRA) method. PRA and informal interviews were conducted with the members of committee of PCF and with (FUGs) of sampled household (HH). We predicted the relation between seedling density of sal (*Shorea robusta*) and saj (Terminalia *alata*) with tree canopy cover by the linear regression equation.

RESULT

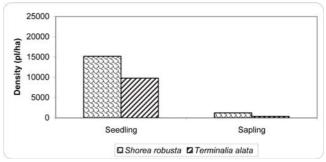
Forest Structure

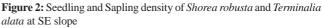
Altogether 36 tree species, 50 shrub species including climber and 39 herb species including herbaceous climber, grasses and pteridophytes were recorded from SE and SW slopes. Shorea robusta (178 pl/ha) was the most densely populated tree at SE slope followed by Terminalia alata (150 pl/ha), Anogeissus latifolia (61 pl/ha), Lagerstroemia parviflora (39 pl/ha), etc (Annex 1). At SW slope, Shorea robusta (172 pl/ ha) was the most densely populated tree species followed by Terminalia alata (86 pl/ha), Anogeissus latifolia (36 pl/ha), Semecarpus anacardium (31 pl/ha), Buchanania latifolia (28 pl/ha), etc.(Annex 2). Similarly, basal area (BA) was the highest for Terminalia alata (11.72 m²/ha) at SE slope and for Shorea robusta (26.47 m²/ha) at SW slope (Annex 1 & 2). Based on IVI Terminalia alata (93.12) was the most dominant tree species at SE slope and Shorea robusta (127.20) at SW slope. (Annex 1& 2). Among the shrub species at SE slope, Phoenix humilis had the highest density (544 pl/ha) followed by Barleria strigosa (422 pl/ha), Millettia extensa (311 pl/ ha), Leea macrophylla (239 pl/ha), etc.(Annex 3) Similarly, at SW slope Phoenix humilis had the highest density (517 pl/ ha) followed by Millettia extensa (411 pl/ha), Leea indica (278 pl/ha), Barleria strigosa (256 pl/ha), etc. (Annex 4). Density of sapling of Shorea robusta (1228 pl/ha) was the highest among the shrubs (including saplings of trees) at SE slope, followed by Terminalia alata (369 pl/ha), Lagerstroemia parviflora (72 pl/ha), etc. (Annex 3). Similarly at SW slope also, saplings of Shorea robusta had the highest density (744 pl/ha) followed by Terminalia alata (267 pl/ha), Buchanania latifolia (100 pl/ha), etc. (Annex 4). Among the herbs *Carex cruciata* was the dominant species with highest IVI at both sites (Annex 5 & 6) Among the seedlings of tree species, the highest IVI was contributed by seedlings of *Shorea robusta* at both slopes followed by *Terminalia alata* (Annex 5 & 6).

Species number, diversity and regeneration

The total number of tree species (S) in tree layer was higher at SE slope than at SW slope and the number of species in shrub layer was higher at SE slope than at SW slope. The two slopes had nearly equal number of species in herbaceous layer. The SW slope had higher species evenness (J) and Simpson's Index of dominance (C) than SE slope Shannon-Weiner Index of species diversity (H) was higher at SW slope than SE slope for all life forms (Table 1).

Alpha (á) diversity was higher at SE slope than at SW slope for all life forms (Table 2). Beta (â) diversities of the two sites were nearly equal for shrub layer but for herbs and tree layer, it was higher for SE slope.





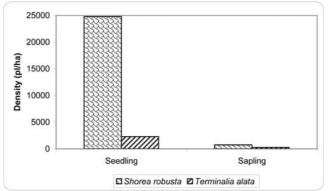


Figure 3: Seedling and Sapling density of *Shorea robusta* and *Terminalia alata* at SW slope

The regeneration potential of Shorearobusta was higher than that of Terminalia alata as indicated by seedling and sapling density of *S. robusta* i.e. 15208 and 1228 pl/ha respectively at SE slope whereas 24792 and 744 pl/ha at SW slope respectively (Figure 2 & 3)

Shorea robusta and Terminalia alata were fairly high regenerating with a typical reverse J- shaped size class distribution (except Shorea robusta at SW slope) (Figure 4,5,6 & 7). The bell - shaped size class distribution curve of *S. robusta* at SW slope (Figure 7) showed the regeneration of *S. robusta* was sporadic. However, regeneration of *Anogeissus latifolia* was found to be very low i.e. no seedling and very few saplings under adult trees.

Above linear regression analysis showed contrasting behavior of *Shorea robusta* and *Terminalia alata* seedling. Seedling density of *S. robusta* declined with the increasing tree canopy cover. However, the relation between seedling density of S. robusta and tree canopy cover was not significant. Seedling density of *T. alata* increased with increasing tree canopy cover.

Forest Management

In January 2003, the forest was officially handed over to the CFUGs as community forest. Based on natural boundaries, the forest has been divided into three blocks and the management plan harvesting operation has been developed on a five year rotational basis. The forest has been opened three times a year at the interval of four months for the collection of fuel wood. People can cut dead tree/shrub and fallen branches (but not live individuals) for firewood, however, some stumps and lopped of branches of trees were observed during the field sampling. After taking permission and paying some royalties according to rules of FUGs committee, member of FUGs can extract wood for agricultural equipments (like plough, juwa, sickle, paddle etc.) and thatching material like Eulaliopsis binnata for making rope. The collection of fodder and rooting material from the forest is allowed twice a week throughout the year. A large proportion of fodder had been derived from the forest before the inception of community management. FUGs committee generally prefer to harvest timber from Shorea robusta and Terminalia alata and firewood of any kind of tree and shrub species annually after taking permission from DFO and sell to the members of comsumer groups, which is the main source of income generation of CFUG. They were harvested 676 cu. ft. timber and 215 quintle firewood in the year 2004/005. The collected income that they spend for the welfare of society and managemwent of forest as well. There are some medicinally valuable plants like Cassia fistula, Semecarpus anacsardium, Curculigo orchioides, etc. As fodder, villagers generally use grasses (herbaceous fodder plants) and tree fodder like Shorea robusta, Terminalia alata, Bridelia retusa, Bauhinia purpurea, Ficus racemusa, Desmodium oojeinense, Schleichera oleosa, Holarhena pubescens, Woodfordia fruticosa, Premna integrifolia etc. S. robusta, T. alata and Banjhi (Anogeissus latifolia) were preferred tree for fodder, but use of these species as fodder was restricted after the

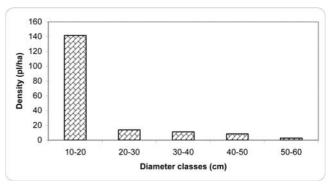


Figure 4: Density of different diameter classes of trees of *Shorea* robusta at SE slope

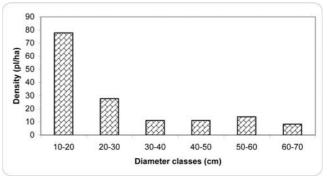
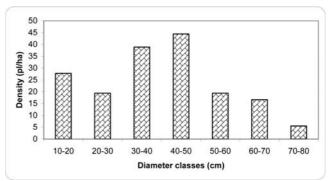
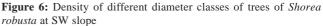


Figure 5: Density of different diameter classes of trees of *Terminalia alata* at SE slope





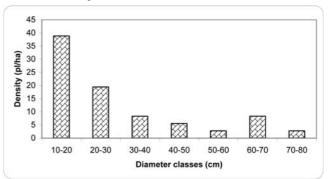


Figure 7: Density of different diameter classes of trees of *Terminalia* alata at SW slope

inception of community management. But people can graze

Their domestic cattle without any restriction. To safe guard and monitor forest the FUGs had kept two forest-guards to patrol the forest area on payment basis. There are several

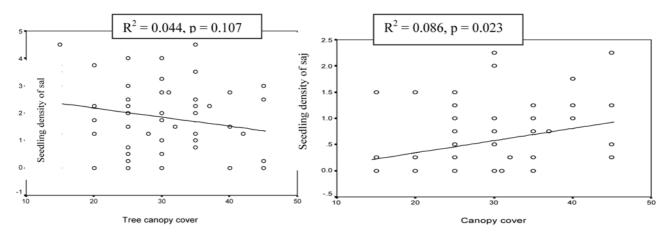


Figure 8: Relation between seedling density of sal (Shorea robusta) and saj (Terminalia alata) with tree canopy cover. The fitted lines are based on the linear regression.

practices prevalent in the area for conservation of forest resources. Some of them include construction of fireline to prevent accidental damage to forest by fire. There are laws and regulation to check illegal poaching of timber and fuelwood. Provisions are made to punish such culprits. The laws are however, poorly implemented. Members of the committee frequently monitor forest resources against such activities They distribute the plant like Khayar (Acacia Catechu), Amala (Phyllanthus emblica), Bakaino (Melia azedarach), Kadam (Anthocephallus cadambar), etc.from their own nursery to the FUGs to plant them in their own land as well as in public lands to reduce the dependency of people on forest for fuel wood .PCF had established nursery but it has already closed. They help at least Rs. 2,000 if any forest user group (FUG) want to installed biogas plant. Participation of sampled households represented that the degree of people's participation was not exciting. People were motivated more to take benefit only rather to conserve it. Participation of FUGs members had been observed implantation activities. Participation of FUGs in meeting and fire control had also been observed very poor (<50% of sampled HH). In spite forest user group committee conduct the people nearby the forest to wipeout forest on payment basis. Thinning process of PCF was demand driven i.e. thinning has been done for the production of additional amount of fuelwood. During thinning process, low quality timber species, shrubs & climbers werw removed for fuelwood which was done before the development of tender/new shoot at the month of November to December. This additional amount supply of fuelwood helped to minimize the gap between fuel wood demand and supply form the collection of dead plant parts.

FUG had planted some NTFPs species like Neem (*Azadirachta indica*), Jamuno (*Syzygium cumini*), Safeda (*Annona squamosa*), Kurilo (*Asparagus racemosus*), Sarpagandha (*Rauwolfia serpentina*), etc. before one year. In PCF, plantation of species for NTFPs was very poor but FUG committee has been searching ways and fund for its plantation and extension. It indicated that the consciousness of FUGs members towards the forest protection and biodiversity conservation had been increased. Questionnaire survey among the local people and field evidence showed that fire

was a major problem, which has inhibit the regeneration of forest. Most of the forest fire occurs accidentally due to careless activities of human. Forest fires were less common in recent year but were more frequent before the beginning of community managemen FUG also claimed that, after the development of CF, the events like grazing, forest fire and illegal cutting of trees decreased considerably.

DISCUSSION

In PCF the number of plant species at both sites were nearly equal i.e. 100 (23 trees, 45 shrubs and 32 herbs) at SE slope (South-East aspect) and 102 (21 trees, shrubs and 32 herbs) at SW slope (South-West aspect), however composition of plant species were different. For example Terminalia alata was the most dominant SE slope (Annex 1) and Shorea robusta at SW slope (Annex 2). Total density of the tree species in the study area ranged from 453 to 550 pl/ha (Annex 1 and 2) Which is lower than in Churia forest of Rupandehi district (1092 - 1153 pl/ha, Marasini 2003) and Bashyal (2005) in tropical forest of Palpa district (654 pl/ha). This value was higher than the values reported for sal forest by Poudel (2000) in a tropical forest of Udayapur district (226.93 pl/ha), Shrestha (2003) in Barandabhar community forest of Chitwan district (85 - 250 pl/ha). The total tree density at both the sites was lower than in Arun River Basin (1125 pl/ha, Duwadee 2000), Shrestha (1997) in Churia forest of eastern Nepal (2189 pl/ha, Bhuju and Yonzon 2000), Chitrepani (Siwalik region) of Malkwan pur district (1326 pl/ha). The low density of Desmodium oojeinense may be due to its specific use for making plough by FUGs. The population of tree species like Acacia catechu, Pterocarpus marsupium, Tectona grandis, Dalbergia latifolia, etc. were lower, so they are rare species. So, such species should not be harvested during fodder collection by FUGs. The basal area is an important criteria for evaluating the timber production in forest ecosystem (Agrawalj, 1992) and maturity/age group of the forests. In contrast, the basal area of PCF was higher than in Saptura National Park (26.28 m²/ha) (Khatri et al.j, 2004) but lower than the value (63.86 m²/ha) reported by Bashyal (2005) for tropical forest of Palpa district. Shrub/sapling density ranged from 4138 - 4708 pl/ha which was similar to the reported

range in Chitrepani, Makwanpur (1786 - 5457 pl/ha, Shrestha 1997), Churia forest of Rupandehi district (4267 - 5222 pl/ha, Marasini, 2003). Shrub density of PCF was higher than that of community and government managed forest of Udayapur district (2756.99 - 3132.07 pl/ha, Poudel 2000) but lower than that of Barandabhar community forest of Chitwan district (5880-5920 pl/ha, Shrestha, 2003). Occurrence of only one tree of Bauhinia purpurea but relatively higher density of its sapling may be due to frequent loping of B. purpurea saplings for fodder (Malla, 2004) and young leaves being eaten as vegetables by members of FUGs. Low abundance of Buchanania latifolia in sapling stage may be due to its wide use for making roof rafters in traditional houses. Among the herbs, Carex cruciata was the most dominant species and can also grow under closed canopy cover. The higher density of Cymbopogon pendulus among the grasses might be due to sunny and exposed area with open canopy because light availability is the most important environmental factor related to graminoid distribution (Pivello et al., 1999). Seedlings of tree species like Shorea robusta and Terminalia alata were frequently distributed with highest density among the seedlings of tree species.

Species Number, Diversity and Regeneration

A total of 125 species of vascular plants have been collected from a total of 0.7 ha sampling area. The number of tree species was less than that of the number of shrub and herb species but the number of shrub species was found higher than the number of herb species (Table 1). The high species number in the studied forest may be due to grazing by livestock, since mild disturbance may increase species richness (Connel, 1978: Petraitis et al., 1989). In the studied forest, high species diversity may be due to high species evenness. The high value of H at SW slope was related with high species evenness (Table 1). The value of H (Table 1) was with in the range of value reported by Duwadee et al (2002) in lower Arun river basin forest of Makalu Barun Buffer Zone (1.64-2.89), Niroula (2004) in Siwalik hills of Ilam (1.74–2.78) but the value was lower than the value reported by Marasini (2003) in Churia forest of Rupandehi (3.12-4.19), Bashyal (2005) in tropical forest of Palpa district (2.08-4.1). Species richness was found highest in forest opened for cattle grazing by Gautam and Watanable (2005) in the hill forests of Gulmi district. The disturbances in the vegetation as grazing by animals, grass cutting and other resource harvest practices decrease the dominance of a few plants by making the environment suitable for invasion of other plants that increase species richness of an area (Collins et al. 1998 and Gough and Grace 1998) than shrubs in Churia forest of Rupandehi district. In the present studied forests, species evenness was higher at SW slope for all life forms (Table 1). The higher species diversity at both sites suggested that nearly equal contribution of several species (high species evenness) increased the species diversity. In the present studied forest species evenness was less for tree layer than for shrub layer. Similar result was reported by Bashyal (2005) in tropical forest of Palpa district. The diversity Index (H) of Shrub was slightly higher than that of tree and herb (Table1) which was due to high species

richness of shrub than tree and herb. In the present study, the highest index of dominance value (C=0.20) was recorded for tree layer at SE slope the index of dominance for trees was higher than the value (C=0.07) for tree layer in Saptura National Park (Khatri *et al.* 2004). In the present study area, alpha (α) diversity was higher at SE slope than at SW slope for all life forms. The alpha diversity was higher for shrub layer at SE slope than tree and herb layer. In the present study area, beta (â) diversity was found to be higher for tree layer at both sites. The low difference in beta diversity of tree, shrub and herb layer (Table 2) indicated that all growth forms responded to environmental factors in similar fashion (Adhikari et al., 1991).Combination of seedling/sapling count and analysis of size class diagram may give actual situation of reproduction (i.e. production of viable seed) and regeneration pattern. The reverse J-shaped size class distribution (except S. robusta at SW slope) (Figure 4, 5, 6 & 7) of Shorea robusta and Terminalia alata in the studied forest indicates sustainable regeneration (Vetaas, 2000). However bell shaped size class distribution of S. robusta at SW slope (figure 6) indicates the lack of sustainable regeneration (Vetaas, 2000). It may be due to severe disturbances at that slopes in the past before conservation. But the higher density of sapling and seedling of S. robusta and T. alata (Annex 3, 4, 5 & 6) at both the slopes showed the regeneration potential was fairly high of these species. Seedling of S. robusta was abundantly present which may be due to thin litter and open canopy. But T. alata had less number of seedling at both slopes (figure 2 & 3). Seeds of T. alata are more palatable for goats and sheeps than S. robusta. Palatable nature of seed and poor resistance of seedling of T. alata against the fire may be the main cause for the less number of its seedling. With the increase of tree canopy cover seedling density of Terminalia alata was found to increase (figure 8) as it favors to grow at moderate side shade but killed by more than one year of heavy over head shade (Jackson 1994). Seedling of Shorea robusta is light demander, so its number was found to increase with the decreasing tree canopy cover (Figure 8). Felling of live trees for timber also created canopy gap and promote regeneration of S. robusta by increasing light penetration. Thus seedlings of Terminalia alata and Shorea robusta were spatially reported in the community which may reduce competition between them. It has been reported that seedlings of T. alata favors to grow at moderate side shade but killed by more than one year of heavy over head shade (Jackson 1994). Seedling of Shorea robusta is light demander, so its number was found to increase with the decreasing shrub density and tree canopy cover (Figure 10). Thus seedlings of Terminalia alata and Shorea robusta were spatially reported in the community which may reduce competition between them. It was observed that during the summer season, there was damage to seedling and tender/new shoot due to fodder collection, grazing and forest fire as well. Due to this reason, the seedlings were unable to grow into young plant which results in the decrease of the regeneration of these plants. Since a long time, there has been a system of free grazing and collection of fodder throughout the year. Trampling and browsing by livestock (Glatzel, 1999; Roder et al., 2002) and

fodder collection leads to the destruction of seedling and sapling, therefore, the density of small diameter classes is low in the forests opened to grazing (Gautam and Watanable, 2004). The local people were aware of the negative impact of grazing and fodder collection to forest regeneration. Nowadays, fodder collection has limited only twice a week throughout the year but free grazing was a common practice in present days too. It would be better to ban grazing during the months of seed germination and new growth or completely ban throughout the year to enhance the natural regeneration. People in the study area depend on forest resources for their subsistence livelihood, primarily as a source fuelwood and fodder. It can be inferred that present forest management strategy has been mainly directed towards the production of wood products. To meet ambitions o0f FUGs, the only easily attainable and viable option they had choosen was extraction of timber to raise the fund. Recent evidence indicates that CFUGs are slowly moving towards active forest management, since the desire to protect forest was observed stronger than before. Concerned efforts by government agencies and nongovernment organizations to provide support services for integrating indigenous knowledge may motivate people to grow more trees on agricultural land (Paudel, 2003), thereby, reducing pressure on forest. Adoption of active forest management activities by empowering the CFUGs seemed to be promoted. Issues related to external influences and other disturbances in the forest could be solved through the concerned authorities of that area. Forest improvement is an indicator to measure the success of Nepal's community forestry program (Pokharel, 2003). On the other hand, through good production of NTFPs and timber as a result of the sustainable management of CF could provide an additional opportunity to the local users in developing their villages and communities to fulfill their basic needs from the forest.

CONCLUSION

After the handover of the forest to the community, the condition of PCF has been improving as the forest contain good forest stocking indicated by its higher species diversity and species richness, high natural regeneration potential and moderate/good shape of trees. The forest is dominated by Shorea robusta and Terminalia alata favored by acidic soil. Natural regeneration potential of S. robusta is high, in spite of pressure of intensive grazing, forest fire and high pressure of resource use. To get more benefits and achieve better management of the forest, there is a need to control free grazing in the forest. Due to increased demand of FPs, the existing operational forest management plans do not seem to be fully functional. So, the effective implementation of the operational plan as approved by DFO, is necessary. Finally, active forest management of PCF by CFUGs can lead to an increased supply of forest products (FPs) resulting in increased benefits to users to fulfill the requirement of FPs.

ACKNOWLEDGEMENTS

We are thankful to local respondence of the community forest for shearing valuable informations. We also thanks the authorities of PCF for giving permission to work in the forest. We are really very greatful to our sister Ramita Acharya, Rohit Paudel, Mahadev Chaudhary and Bishwanath Chaudhary, The member FUGs of PCF for their help in field work. I also indebted to my friend Amar Nath Sharma for his help in computer work.

Annex-1: Density (D, Pl/ha), Relative Density (RD, 9	6), Frequenc	y (F, %), Relat	ive Freque	ency (RF, %),	Basal Area ((BA, m ² /ha), Relative Ba	sal
Area (RBA, %) and Importance Value Index (IVI) of	tree species	at SE slope					
_	-	-					_

SN	Name of the species	D	RD	F	RF	BA	RBA	IVI
51	Name of the species	(pl/ha)	(%)	(%)	(%)	(m²/ha)	(%)	111
1	Terminalia alata	150	27.27	77.77	26.17	11.77	39.66	93.12
2	Shorea robusta	177.77	32.32	50	16.83	5.61	18.91	68.07
3	Anogeissus latifolia	61.11	11.11	41.66	14.02	5.51	18.56	43.698
4	Lagerstroemia parviflora	38.88	7.07	33.33	11.21	0.57	1.92	20.215
5	Buchanania latifolia	25	4.54	22.22	7.47	1.31	4.41	16.44
6	Adina cordifolia	25	4.54	2.77	0.93	1.730	5.82	11.30
7	Semecarpus anacardium	11.11	2.02	11.11	3.73	0.222	0.74	6.50
8	Mangifera indica	2.77	0.50	2.77	0.93	0.836	2.81	4.25
9	Dalbergia latifolia	5.55	1.00	5.55	1.86	0.172	0.57	3.45
10	<i>Hydrangea</i> sp.	5.55	1.00	5.55	1.86	0.122	0.41	3.28
11	Schleichera oleosa	2.77	0.50	2.77	0.93	0.529	1.78	3.21
12	Diospyros tomentosa	5.55	1.00	5.55	1.86	0.086	0.28	3.16
13	Miliusa tomentosa	5.55	1.00	5.55	1.86	0.080	0.26	3.14
14	Wendlandia puberula	5.55	1.00	5.55	1.86	0.058	0.19	3.07
15	Desmodium oojeinense	2.77	0.50	2.77	0.93	0.326	1.09	2.53
16	Acacia catechu	5.55	1.00	2.77	0.93	0.174	0.58	2.52
17	Phyllanthus emblica	2.77	0.50	2.77	0.93	0.188	0.63	2.06
18	Cassia fistula	2.77	0.50	2.77	0.93	0.157	0.52	1.96
19	Stereospermum chelonoides	2.77	0.50	2.77	0.93	0.080	0.26	1.70
20	Zizyphus incurve	2.77	0.50	2.77	0.93	0.060	0.20	1.63
21	Mallotus philippinensis	2.77	0.50	2.77	0.93	0.038	0.12	1.56
22	Bauhinia purpurea	2.77	0.50	2.77	0.93	0.033	0.11	1.54
23	Aesandra butyracea	2.77	0.50	2.77	0.93	0.019	0.06	1.49
	Total	549.87	99.88	297.08	100	29.68	100	299.982

SN	Name of the species	D	RD	F	RF	BA	RBA	IVI
		(pl/ha)	(%)	(%)	(%)	(m²/ha)	(%)	
1	Shorea robusta	172.22	38.04	80.55	27.11	26.47	62.04	127.20
2	Terminalia alata	86.11	19.02	44.44	14.95	7.96	18.66	52.64
3	Anogeissus latifolia	36.11	7.97	33.33	11.21	2.23	5.24	24.43
4	Lagerstroemia parviflora	19.44	6.74	16.66	9.34	0.39	1.57	20.83
5	Semecarpus anacardium	30.55	6.13	27.77	8.41	0.67	2.20	17.67
6	Buchanania latifolia	27.77	4.29	25	5.60	.94	0.93	16.93
7	Wendlandia coriacea	13.88	3.06	11.11	3.73	0.21	0.51	7.20
8	Adina codifolia	8.33	1.84	8.33	2.80	0.86	2.01	6.65
9	Desmodium oojeinense	8.33	2.45	5.55	2.80	1.10	0.27	6.29
10	Cornus oblonga	11.11	1.84	8.33	2.80	0.11	0.30	5.52
11	Diospyros tomentosa	8.33	1.84	8.33	1.86	0.13	2.58	4.94
12	Schleichera oleosa	2.77	1.22	2.77	0.93	0.72	0.96	3.23
13	Stereospermum chelonoides	5.55	0.61	2.77	0.93	0.41	1.68	3.11
14	Tectona grandis	2.77	0.61	2.77	0.93	0.06	0.18	1.95
15	Mallotus philipinensis	2.77	0.61	2.77	0.93	0.08	0.15	1.73
16	Terminalia chebula	2.77	0.61	2.77	0.93	0.06	0.14	1.69
17	Hymenodictyon excelsum	2.77	0.61	2.77	0.93	0.05	0.13	1.67
18	Pterocarpus marsupium	2.77	0.61	2.77	0.93	0.05	0.13	1.67
19	Phyllanthus emblica	2.77	0.61	2.77	0.93	0.04	0.11	1.65
20	Miliusa tomentosa	2.77	0.61	2.77	0.93	42.67	0.07	1.58
21	Syzygium cumini	2.77	0.61	2.77	0.93	0.03	0.14	1.31
	Total	452.66	99.98	297.1	99.99	42.67	100	299.97

Annex -2: Density (D, Pl/ha), Relative Density (RD, %), Frequency (F, %), Relative Frequency (RF, %), Basal Area (BA, m²/ha), Relative Basal Area (RBA, %) and Importance Value Index (IVI) of tree species at SW slope

REFERENCES

- Acharya, K.P. 2003. Changing strategy for community forestry in Nepal: The case for active management. *The Journal of Forest Policy.* **10**(1): 43-45.
- Agrawal, S.K. 1992. *Fundamental of Ecology*. Ashish publishing House, New Delhi, 216 p.
- Anonymous 2007. Rupandehi jilla ek parichaya (In Nepali) District development committee, Rupoandehi District, Nepal.
- Bashyal, S. 2005. Quantitative analysis and regeneration of Shorea robusta and Terminalia alata of tropical forest in Palpa district.
 M.Sc. thesis. Central Department of Botany, Tribhuvan University, Kathmandu, Nepal. 74 p.
- Connel, J.H. 1978. Diversity in tropical rain forest and coral reefs. *Science* **199**: 1302-1330.
- Duwadee, N.P.S., R.P. Chaudhary, V.N.P. Gupta and O.R. Vetaas. 2002. Species diversity of *Shorea robusta* forest in lower basin of Makalu Barun National Park, Nepal. In: (eds. RP Chaudhary, BP Subedi, OR Vetaas and TH Aase), *Vegetation and Society: their interactions in the Himalayas.* pp. 56-64.
- Fatubarin, A. 1987.Obsevation on the natural regeneration of the woody plants in a savanna ecosystem in Nigeria. *Tropical Ecology*:28:1-8
- Gautam, C.M. and T. Watanable. 2004. Land cover change in Himalaya with special reference to forest disturbance: a case of Bharse area, Lesser Himalaya, West Central Nepal. *Himalayan Journal of Sciences* 2(4): 138-139.
- Glatzel, G. 1999. Historic forest use and its possible implication to recently accelerated tree growth in Central Europe. In: Karjalainen T, H Spieker, O Laroussine (eds.), *Causes and consequences of accelerated tree growth in Europe.* Joensuu, Finland: European Forest Institute. 65-74 p.
- GoN. 2007. Community forestry: Achievements and limitations in the Mid-Western region. Kathmandu: Department of Forest. Community Forestry Division Government of Nepal. *Community Forestry Bulleting* 12: 17-34.
- Jackson, J.K. 1994. *Manual of afforestation in Nepal*. Vol I and II. Forest Research and Survey center, Kathmandu, Nepal.

- Khatri, P.K., N.G. Totey and R.K. Pandey. 2004. Altitudinal variation in Satpura National Park. *Indian Forester* **130**: 1141-1154.
- Magurran. A.E. 2004. *Measuring Biological Diversity*. Blackwell Publishing, United Kingdom, 256 p.
- Malla, M.B. 2004. Chemical composition and feed value of fodder trees from Palpa district, Nepal. *Banko Jankari* 14(1): 27-30
- Marasini, S. 2003. Vegetation analysis of churiya forest in Rupandehi, Nepal. M.Sc. thesis. Central Department of Botany, Tribhuvan University, Kathmandu, Nepal. 91 p.
- Metz, J.J. 1991. Vegetation assessment and research methods for community forestry in Nepal. A working paper submitted to the Environment and Policy Institute, East-West center, Honolu, Hawaii.
- MoPE. 2004. National action programme on land degradation and desertification in the context of the UN convention to combat desertification. Ministry of population and environment, Kathmandu, Nepal.
- Nightiangle, A.J. 2002. Participation or just sitting in? The dynamics of gender and caste in community forestry. *Journal of Forest and Livelihood* **2**(1): 17-24.
- Niroula, R.K. 2004. *Phytodiversity and soil study of Siwalik Hills of Illam, Nepal.* M.Sc. thesis. Central Department of Botany, Tribhuvan University, Kathmandu, Nepal. 78 p.
- NPC. 2001. Midterm evaluation of the Ninth Five Year Plan. National Planning Commission, Kathmandu, Nepal.
- Paudel, A. 2006. Assessment of the status of the floral diversity and the management practices (A case study in Hasantar community forest, Lalitpur). M.Sc. thesis. Central Department of Environmental Science, Tribhuvan University, Kathmandu, Nepal. 60 p.
- Petraitis, P.S., RE Lathamm and RA Niesenbau. 1989. The maintenance of species diversity by disturbance. *Quarterly Review of Biology* **64**: 393-418.
- Pivello, V.R., N.S. Claudia and TM Sorgio (1999). Alien grasses in Brazilian Savanas: A threat to Biodiversity. *Biodiversity and Conservation* 8(9): 1281-1894.
- Pokharel, B.K. and Nurse, M. 2005. Forests and people's livelihood: Benefiting the poor from community forestry. *Journal of Forest and Livelihood* **4**: 19-20.

Annex-3: Density (D pl/ha), Relative Density (RD, %), Frequency (F, %), Relative Frequency (RF, %), Coverage (C, %), Relative Coverage
(RC, %) and Importance Value Index (IVI) of shrub layer at SE slope.

SN	Name of the species	D (pl/ha)	RD (%) Shrubs	F (%)	RF (%)	C (%)	RC (%)	IVI
1	Phoenix humilis	544.44	11.56	45.83	8.62	7.29	10.23	30.416
2	Barleria strigosa	422.22	8.96	31.94	6.0	3.75	5.26	20.237
3	Millettia extensa	311.11	6.60	25.00	4.70	4.2	5.89	17.201
4	Leea macrophylla	238.88	5.07	30.55	5.74	2.67	3.74	14.56
5	Leea indica	216.66	4.60	16.66	3.13	2.32	3.25	10.96
6	Woodfordia fruticosa	100	2.12	22.22	4.18	2.32	3.25	9.55
7	Grewia angustifolia	161.11	3.42	18.05	3.39	1.35	1.89	8.70
8	Bauhinia vahlii	66.66	1.41	11.11	2.09	2.46	0.82	6.94
9	Indigofera pulchella	61.11	1.29	8.33	1.56	1.14	1.60	4.46
10	Flemingia macrophylla	72.22	1.53	8.33	1.56	0.59	0.82	3.92
11 12	Marsdenia tinctoria Phyllodium pulchellum	66.66 50.00	1.41	5.55 6.94	1.04 1.30	0.90 0.72	1.26 1.01	3.71
12	Helicteres isora	38.88	1.06 0.82	6.94	1.30	0.72	0.47	3.37 2.60
13	Colebrookea oppositifolia	27.77	0.82	5.55	1.04	0.65	0.47	2.54
15	Grewia tiliaefolia	5.55	3.42	1.38	3.39	1.35	1.89	2.34
16	Ampelocissus divericata	27.77	0.58	5.55	1.04	0.31	0.43	2.06
17	Spatholobus parviflorus	16.66	0.35	4.16	0.78	0.45	0.63	1.76
18	Xeromphis spinosa	16.66	0.35	4.16	0.78	0.45	0.63	1.76
19	Jasminum officinalae	16.66	0.15	4.16	0.78	0.31	0.43	1.56
20	Combretum roxburghii	16.66	0.35	2.77	0.52	0.41	0.57	1.44
21	Sida cordata	22.22	0.47	4.16	0.78	0.13	0.18	1.43
22	Asparagus racemosus	22.22	0.47	4.16	0.78	0.10	0.14	1.39
23	Pavetta tomentosa	11.11	0.23	2.77	0.52	0.41	0.57	1.32
24	Phyllanthus reticulatus	16.66	0.35	4.16	0.78	0.13	0.18	1.31
25	Reissantia arborea	16.66	0.35	2.77	0.52	0.24	0.33	1.20
26	Cissus repens	11.11	0.23	2.77	0.52	0.24	0.33	1.08
27	Xylosoma controversum	11.11	0.23	2.77	0.52	0.24	0.33	1.08
28	Úrena lobata	22.22	0.47	2.77	0.52	0.06	0.08	1.07
29	Bridelia retusa	5.55	0.11	1.38	0.25	0.41	0.57	0.94
30	<i>Clausena</i> sp.	11.11	0.23	2.77	0.52	0.06	0.08	0.83
31	Inula cappa	11.11	0.23	2.77	0.52	0.06	0.08	0.83
32	Smilax ovalifolia	11.11	0.23	1.38	0.25	0.20	0.28	0.77
33	Glochidion sp.	5.55	0.11	1.38	0.25	0.20	0.28	0.65
34	Phlogacanthus thyrsiflorus	5.55	0.11	1.38	0.25	0.20	0.28	0.65
35	Desmodium gangeticum	11.11	0.23	1.38	0.25	0.03	0.04	0.53
36	Antidesma acuminatum	5.55	0.11	1.38	0.25	0.03	0.04	0.41
37	Ardisia solanacea	5.55	0.11	1.38	0.25	0.03	0.04	0.41
38	Camylotropis speciosa	5.55	0.11	1.38	0.25	0.03	0.04	0.41
39	Desmodium laxiflorum	5.55	0.11	1.38	0.25	0.03	0.04	0.41
40	Mimosa rubicaulis	5.55	0.11	1.38	0.25	0.20	0.28	0.41
41	Paederia foetidia	5.55	0.11	1.38	0.25	0.03	0.04	0.41
42	Premna integrifolia	5.55	0.11	1.38	0.25	0.03	0.04	0.41
43	Thespesia lampas	5.55	0.11	1.38	0.25	0.03	0.04	0.41
44	Shorea robusta	1227.77	ree Saplings 26.07	61.11	11.49	14.97	21.01	58.585
44 45		369.44	7.84		13.06	10.9	15.30	
45 46	Terminalia alata Lagerstroemia parviflora	72.22	1.53	69.44 12.5	2.35	2.18	3.06	36.21 6.934
40 47	Holarhena pubscens	44.44	2.60	9.72	1.82	1.31	1.83	6.259
48	Zizyphus incurva	33.33	0.70	6.94	1.30	0.55	0.47	2.782
40 49	Semecarpus anacardium	27.77	0.58	6.94	1.30	0.55	0.47	2.782
50	Mallotus philippinensis	22.22	0.38	5.55	1.04	0.62	0.87	2.373
51	Miliusa tomentosa	16.66	0.35	4.16	0.78	0.62	0.37	1.765
52	Anogeissus latifolia	22.22	0.47	4.16	0.78	0.27	0.37	1.623
53	Buchanania latifolia	11.11	0.23	2.77	0.52	0.55	0.77	1.526
54	Cornus oblonga	16.66	0.35	4.16	0.78	0.27	0.37	1.505
55	Wendlandia puberula	11.11	0.23	2.77	0.52	0.62	0.87	1.426
56	Diospyros tomentosa	16.66	0.35	2.77	0.52	0.24	0.33	1.204
57	Adina cordifolia	11.11	0.23	2.77	0.52	0.24	0.08	1.086
58	Aegle marmelos	16.66	0.35	2.77	0.52	0.03	0.04	0.914
59	Cassia fistula	11.11	0.23	2.77	0.52	0.10	0.14	0.896
60	Dalbergia latifolia	11.11	0.23	2.77	0.52	0.06	0.08	0.836
61	Bauhinia purpurea	11.11	0.23	2.77	0.52	0.06	0.08	0.826
62	Desmodium oojeinense	5.55	0.11	1.38	0.25	0.03	0.04	0.416
63	Ficus racemosa	5.55	0.11	1.38	0.25	0.03	0.04	0.416
64	Phyllanthus emblica	5.55	0.11	1.38	0.25	0.03	0.04	0.416
65	Schleichera oleosa	5.55	0.11	1.38	0.25	0.03	0.04	0.416
11	Sterculia villosa	16.66	0.35	4.16	0.78	0.06	0.08	0.416
66	Sterculta villosa	4708.05	99.98	531.51	100	95.52	99.96	299.94

Annex-4: Density (D, pl/ha), Relative Density (RD, %), Frequency (F, %), Relative Frequency (RF, %), Coverage (C, %), Relative Coverage
(RC, %) and Importance Value Index (IVI) of Shrub layer at SW slope

$ \begin{array}{ c c c c c c c c c c c c c c c c c c c$	SN	Name of the species	D (pl/ha)	RD (%) Shrubs	F (%)	RF (%)	C (%)	RC (%)	IVI
2 Alillettia externa 411.11 9.93 33.33 6.18 5.27 0.009 22 3 Buahimis vahii 161.11 3.89 31.94 5.93 4.58 8.77 18 4 Leeen indica 277.77 6.71 19.44 3.61 2.29 5.25 12 6 Barleria strigssa 255.55 6.17 16.66 3.09 1.84 3.52 12 7 Grevis angestifolia 205.55 4.66 1.61 1.11 2.06 0.07 1.85 5 9 Indigoring patchella 666.66 1.61 1.11 2.06 0.07 1.85 5 10 Woodforda fratecoa 44.44 1.07 9.73 8.33 1.54 0.77 1.37 4 4 Ampedicisa diversita 33.33 0.80 9.33 1.54 0.72 1.37 4 4 Ampedicisa diversita 33.33 0.80 0.84 1.28 0.77	1	Phoenix humilis			47.22	8.76	6.56	12.56	33.81
$ \begin{array}{ c c c c c c c c c c c c c c c c c c c$									26.21
4 Leea indica 277,7 6,71 19,44 3,61 2.95 5,65 15 5 Leea macrophylla 172,22 4,16 29,16 5,41 17,70 13,75 12 6 Barleris strigona 225,55 6,17 16,66 3,09 1,18 3,52 11 7 1,77 1,87 15,27 2,83 0,09 1,13 5 7 1,87 1,52,7 2,83 0,19 1,33 4 7 2,22 1,71 1,88 2,57 0,11 1,31 4 7 2,22 1,73 1,88 0,33 3,44 0,71 1,35 2 1 11 1,26 2,77 1,80 0,62 1,11 3,53 0,13 9,72 1,80 0,62 1,11 3,55 1,03 0,11 1,32 2 1 3,11 2,22 0,53 5,55 1,03 0,11 1,32 2									18.59
6 Barleria strigiona 255.55 6.17 16.666 3.09 18.4 3.52 12 7 Grevia angent/film 205.55 6.17 16.666 3.09 18.4 3.52 12 8 Imida cappa 77.77 1.87 15.27 2.83 0.09 1.13 5 10 Woodfordu fruitcosa 44.44 1.07 9.72 1.80 1.0 1.91 4 11 Heiteres isora 72.22 1.74 13.88 2.57 0.17 1.32 4 12 Classinia interioria 50 1.20 9.72 1.80 0.62 1.18 3 13 Zzyphon sylopyrus 5.55 0.13 0.83 1.54 0.71 1.36 3 14 Amgeocissus divericata 38.88 0.93 8.33 1.54 0.71 1.36 3 15 Zisphonesko appesitifidia 22.22 0.53 5.55 1.03 0.01 0.19 1 14 Amgeorase regensitifidia 22.22 0.53 5.55 1.03		Leea indica	277.77						15.97
7 Circuia angistificita 20555 4.96 2.9.16 5.41 1.1.2 2.3 0.59 1.1.3 5 9 Indiggera publichula 66.66 1.61 11.1.1 2.06 0.97 1.85 5 9 Indiggera publichula 66.66 1.61 11.1.1 2.06 0.97 1.85 5 11 Helicteres isora 72.2.2 1.74 1.3.88 2.57 0.17 1.3.2 4 12 Classen ap. 50 1.20 8.33 1.54 0.77 1.3.6 3 13 Marxdenia tincorai 50 1.20 8.33 1.54 0.71 1.3.6 3 14 dagosprass 5.55 0.13 9.72 1.80 0.62 1.1.8 3 15 Zizphos xylogyrus 5.55 0.13 9.77 0.51 0.31 0.39 0.2 16 Colorbrokes appositifolia 22.22 0.53 5.55 1.03 0.01	5	Leea macrophylla	172.22	4.16	29.16	5.41	1.70	3.25	12.82
8 Imide cappia 77.7 1.87 15.27 2.83 0.059 1.13 5.5 9 Indiggor pulchella 66.66 1.61 1.11 2.06 0.97 1.83 5.5 10 Woodfordia fraticosa 44.44 1.07 9.72 1.80 0.10 1.91 4.4 11 Itele constructures 50 1.20 9.72 1.80 0.62 1.13 4.4 12 Classicita interioria 30 1.20 8.33 1.54 0.71 1.36 3.3 13 Zappins sylopyrus 5.55 0.13 0.83 1.59 22 1.30 0.59 1.13 4.3 14 Ampelocisus divericutu 38.88 0.93 8.33 1.54 0.71 1.35 23 15 Colobrooke oppositifui 22.22 0.53 5.55 1.03 0.10 0.10 0.11 1.11 120 Colobrooke oppositifui 11.11 0.26 2.77	6	Barleria strigosa	255.55		16.66	3.09		3.52	12.78
9 Indiggrier aptichella 66.66 1.61 11.11 2.06 0.97 1.85 5 10 Woodfroid printsora 74.22 1.74 13.88 2.57 0.17 1.32 4 11 Helicteres isora 50 1.20 8.33 1.54 0.72 1.37 4 14 Ampedenia trincirai 50 1.20 8.33 1.54 0.71 1.36 3 15 Zzyphus sylopyrus 5.55 0.13 9.72 1.80 0.62 1.18 3 16 Glochidin sp. 11.11 0.26 2.77 0.51 0.83 0.51 0.03 0.01 0.19 1 210 Colebrooka appositifolia 22.22 0.53 5.55 1.03 0.01 0.19 1 211 Asparagus recemusa 27.77 0.67 4.16 0.77 0.13 0.24 0.4 22 0.53 5.55 1.03 0.024 0.45 1.1	7	Grewia angustifolia	205.55	4.96	29.16	5.41	1.25	2.39	12.77
10 Woodfordia fratecoa 44.44 1.07 9.72 1.80 1.0 1.91 4 11 Helicteres isora 72.22 1.74 1.38 2.57 0.17 1.32 4 12 Clausena sp. 50 1.20 9.72 1.80 0.59 1.13 4 14 Ampelocissus divericata 38.88 0.93 8.33 1.54 0.71 1.36 3 15 Zizpibus sylogyrus 5.55 0.13 9.72 1.80 0.62 1.77 0.51 0.83 1.59 2 10 Golebrookea appositipilia 22.22 0.53 5.55 1.03 0.01 0.19 1.1 11 Aspargues racemosus 27.77 0.67 4.16 0.77 0.10 0.19 1.1 12 Assimum officinalce 1.1.11 0.26 2.77 0.51 0.24 0.45 1.1 12 Assimum officinalce 1.1.11 0.26 2.77 0.51 <td>8</td> <td>Inula cappa</td> <td>77.77</td> <td>1.87</td> <td>15.27</td> <td>2.83</td> <td>0.59</td> <td>1.13</td> <td>5.84</td>	8	Inula cappa	77.77	1.87	15.27	2.83	0.59	1.13	5.84
11 Helicitares form 72.22 1.74 1.38 2.57 0.17 1.32 4 12 Classens op. 50 1.20 8.33 1.54 0.72 1.33 4 13 Marsdenia functoria 38.88 0.93 8.33 1.54 0.71 1.36 33 15 Zizythus xylogyrus 5.55 0.13 9.72 1.80 0.62 1.18 3 16 Glochidian sp. 11.11 0.26 2.77 0.51 0.83 0.31 0.99 2 2 17 Smilar ovalfibia 2.222 0.53 5.55 1.03 0.01 0.19 1 21 Ayparages recensous 2.277 0.67 4.16 0.77 0.13 0.24 1 22 Automan acuminatum 16.66 0.40 2.77 0.51 0.24 0.44 0.45 1 24 Zamman agricinata 11.11 0.26 2.77 0.51 0.24 0.44 0.45 1 25 Combretum recoburybii 11.11 <		Indigofera pulchella	66.66						5.52
12 Clausene sp. 50 1.20 9.72 1.80 0.59 1.13 4 13 Marsdenia interioria 50 1.20 8.33 1.54 0.72 1.86 0.62 15 Zizyphin sylopyras 5.55 0.13 9.72 1.80 0.62 1.18 3.3 16 Glochidion sp. 11.11 0.26 2.77 0.51 0.83 1.59 2 17 Suita constificita 2.222 0.53 5.55 1.03 0.010 1.92 2 10 Carsengis recensus 2.777 0.67 4.16 0.77 0.10 0.19 1 12 Appendias recensus 2.777 0.67 4.16 0.77 0.13 0.24 0.45 1 12.3 Janifesma cominatum 16.66 0.40 2.77 0.51 0.24 0.45 1 13.4 Appendiam lactiforian 16.66 0.40 2.77 0.51 0.24 0.45 1 14.2 Appendiam lactiforian 16.16 0.40 2.77 <	10	Woodfordia fruticosa			9.72	1.80	1.0		4.78
13 Marsdenia tinctoria 50 1.20 8.33 1.54 0.72 1.37 4 14 Ampelocissus divertata 38.88 0.93 8.33 1.54 0.71 1.36 33 15 Zizyphus xylopyrus 5.55 0.13 9.72 1.80 0.62 1.18 3 16 Glochidhar sp. 11.11 0.26 2.77 0.51 0.83 0.31 0.59 2 17 Smilac ovalificita 22.22 0.53 5.55 1.03 0.01 0.19 1 12 Actiona commanta 2.222 0.53 5.55 1.03 0.06 0.11 1.1 21 Artafoxan acuminatum 16.66 0.40 2.77 0.51 0.24 0.45 1.1 22 Artafoxan acuminatum 16.66 0.40 2.77 0.51 0.24 0.45 1.1 24 Zehmeria indica 11.66 0.40 2.77 0.51 0.06 0.11 1.0 25 Combream roxburghti 11.11 0.26 2.77		Helicteres isora							4.64
14 Ampelocissus divericata 38.88 0.93 8.33 1.54 0.71 1.36 0.33 15 Zizypin sxylopyrus 5.55 0.13 9.72 1.80 0.62 1.18 3 16 Glochidlor sp. 11.11 0.26 2.77 0.51 0.33 1.59 2 18 Cissus repert 22.32 0.53 5.55 1.03 0.01 0.19 1 21 Agarogus racemous 27.77 0.67 4.16 0.77 0.13 0.24 1.1 22 Jatistama acuminatum 16.66 0.40 4.16 0.77 0.13 0.24 1.4 24 Zehneria indica 16.66 0.40 2.77 0.51 0.24 0.45 1.1 25 Amitisma acuminatum 16.66 0.40 2.77 0.51 0.24 0.45 1.1 26 Morray koenigi 11.11 0.26 2.77 0.51 0.20 0.38 1.1 26 Morray koenigi 11.11 0.26 2.77 0.51 0.		Clausena sp.							4.14
15 Zizyphus xylopyrus 5.55 0.13 9.72 1.80 0.62 1.11 0.26 2.77 0.51 0.83 1.59 2 17 Smilax ovalifolia 33.33 0.80 6.64 1.28 0.17 1.32 22 18 Cissus repent 22.22 0.53 5.55 1.03 0.01 0.19 1.1 20 Aeromphis spinosa 22.22 0.53 5.55 1.03 0.06 0.11 1.1 21 Artidisema acuminatum 16.66 0.40 4.16 0.77 0.10 0.19 1.1 22 Artidisema acuminatum 16.66 0.40 2.77 0.51 0.24 0.45 1.1 24 Minitacia 11.11 0.26 2.77 0.51 0.24 0.45 1.1 25 Combruin roxingtiii 11.11 0.26 2.77 0.51 0.06 0.11 0.1 26 Soptopsis buchanomiii 11.11 0.26 2.77 0.51 0.06 0.11 0.0 27 Desmodiu									4.12
16 Glochidon sp. 11.11 0.26 2.77 0.51 0.83 1.59 2.2 17 Suita ovalifolia 33.33 0.80 6.94 1.28 0.17 1.32 2 18 Cissur repent 22.32 0.53 5.55 1.03 0.01 0.19 1. 21 Argaregus racemosus 27.77 0.67 4.16 0.77 0.13 0.24 1.1 22 Aritisana acuminatum 16.66 0.40 4.16 0.77 0.13 0.24 0.45 1. 24 Zetheria indica 16.66 0.40 2.77 0.51 0.24 0.45 1. 25 Combretum roxburghi 11.11 0.26 2.77 0.51 0.24 0.45 1. 26 Marya koenigi 11.11 0.26 2.77 0.51 0.13 0.24 0.45 1. 27 Desmodium laxiforum 16.66 0.40 2.77 0.51 0.06 0.									3.87
17 Smilac ovalifolia 33.33 0.80 6.94 1.28 0.17 1.32 22 18 Cister repens 22.22 0.53 5.55 1.03 0.01 0.19 1 19 Colebrookea appositifolia 22.22 0.53 5.55 1.03 0.06 0.11 1 21 Appragus recemonsa 22.77 0.67 4.16 0.77 0.13 0.24 0.45 1.1 22 Jamilham officinalae 11.66 0.40 2.77 0.51 0.24 0.45 1.1 23 Jamilham officinalae 11.66 0.40 2.77 0.51 0.24 0.45 1.1 24 Combrun roxinghii 11.11 0.26 2.77 0.51 0.20 0.38 1.1 25 Combrun roxinghia 11.11 0.26 2.77 0.51 0.02 0.38 0.0 26 proprolegis buchanoniii 11.11 0.26 2.77 0.51 0.06 0.11 0 30 Poesteria foetidia 11.11 0.26 2.	15	Zizyphus xylopyrus	5.55						3.11
18 Cissus reprins 22.22 0.53 5.55 1.03 0.01 0.19 1.1 20 Actromphis spinosa 22.22 0.53 5.55 1.03 0.06 0.11 1.1 21 Asparagus racemosus 27.77 0.67 4.16 0.77 0.13 0.24 1.1 22 Antikasma acuminatum 16.66 0.40 4.16 0.77 0.13 0.24 0.45 1.1 23 Antikasma acuminatum 16.66 0.40 2.77 0.51 0.24 0.45 1.1 24 Zehrera indrac 16.66 0.40 2.77 0.51 0.20 0.38 0.1 25 Combretum roxburghii 11.11 0.26 2.77 0.51 0.06 0.11 0.1 26 Marryagus roxing laber 11.11 0.26 2.77 0.51 0.06 0.11 0.0 27 Desporting laber 11.11 0.26 2.77 0.51 0.06 0									2.47
19 Colebro-base appositificia 22.22 0.53 5.55 1.03 0.06 0.11 1 20 Xeromphis spinosa 22.22 0.53 5.55 1.03 0.06 0.11 1 21 Apparagus racemonisus 27.77 0.67 4.16 0.77 0.13 0.24 0.45 1. 23 Jassimium officinalca 11.11 0.26 2.77 0.51 0.24 0.45 1. 24 Zehneria indica 16.66 0.40 2.77 0.51 0.06 0.11 1 25 Combertum roxburghii 11.11 0.26 2.77 0.51 0.06 0.11 1 26 Zproptepsix buchamanii 11.11 0.26 2.77 0.51 0.06 0.11 0.13 0.24 0.45 0.13 0.24 0.45 0.14 0.13 0.24 0.45 0.13 0.24 0.38 0.0 0.03 0.05 0.00 0.05 0.0 0.13									2.41
20 Xeromphis spinosa 22.22 0.53 5.55 1.03 0.06 0.11 1 21 Asprayer accensorsus 27.77 0.67 4.16 0.77 0.10 0.19 1 23 Jassimum officinalae 11.11 0.26 2.77 0.51 0.24 0.45 1 24 Zehmeria indica 11.666 0.40 2.77 0.51 0.24 0.45 1 25 Combretum roxburghii 11.11 0.26 2.77 0.51 0.24 0.45 1 26 Marzya koenigii 11.11 0.26 2.77 0.51 0.06 0.11 1 27 Desmodium kavifforum 16.66 0.40 2.77 0.51 0.06 0.11 0 29 Polytamins reticulanus 11.11 0.26 2.77 0.51 0.06 0.11 0 20 0.38 0 0.11 0 2.55 0.13 1.38 0.25 0.03									2.15
21 Asparrigus racemosus 27.77 0.67 4.16 0.77 0.10 0.19 1 22 Autidesma acuminatum 16.66 0.40 4.16 0.77 0.51 0.24 0.45 1. 23 Jasminum officinalae 11.11 0.26 2.77 0.51 0.24 0.45 1. 24 Zehneria indica 11.11 0.26 2.77 0.51 0.24 0.45 1. 25 Combortum rotsburghii 11.11 0.26 2.77 0.51 0.02 0.38 0. 27 Desmodium laxiflorum 16.66 0.40 2.77 0.51 0.06 0.11 0. 28 Phyllanthus reticulatus 11.11 0.26 2.77 0.51 0.06 0.11 0. 30 Pacederia foetusa 5.55 0.13 1.38 0.25 0.20 0.38 0. 31 Probasitic Aretusa 5.55 0.13 1.38 0.25 0.00 0									1.75
21 Apparages racemosus 27.77 0.67 4.16 0.77 0.10 0.19 1 22 Antidesma acuminatum 16.66 0.40 4.16 0.77 0.51 0.24 0.43 1 24 Zehneria indica 16.66 0.40 2.77 0.51 0.24 0.45 1 25 Combretum rosburghii 11.11 0.26 2.77 0.51 0.24 0.45 1 26 Muraya konigit 11.11 0.26 2.77 0.51 0.024 0.45 1 27 Desmodium laciflorum 16.66 0.40 2.77 0.51 0.06 0.11 0 0.29 0.7910epsis buchanamiti 11.11 0.26 2.77 0.51 0.06 0.11 0 0 3 Bridela retusa 5.55 0.13 1.38 0.25 0.20 0.38 0 3 0.35 0 0.43 0.05 0 0 3 Dichosona controversim 11.11 <							0.06		1.67
23 Jasminum officinalae 11.11 0.26 2.77 0.51 0.24 0.45 1 24 Zchneria indica 16.66 0.40 2.77 0.51 0.24 0.45 1 25 Combretum roxburghii 11.11 0.26 2.77 0.51 0.24 0.45 1 26 Murraya konigii 11.11 0.26 2.77 0.51 0.03 0.24 0.45 1 27 Desmodium laxiflorum 16.66 0.40 2.77 0.51 0.06 0.11 1 28 Phyllamhus reticulatus 11.11 0.26 2.77 0.51 0.06 0.11 0 31 Pogostemon glaber 11.11 0.26 2.77 0.51 0.03 0.05 0 32 Sida cordat 11.11 0.26 2.77 0.51 0.03 0.05 0 33 Bridelia retusa 5.55 0.13 1.38 0.25 0.00 0.11 0 <td></td> <td>Asparagus racemosus</td> <td>27.77</td> <td></td> <td></td> <td></td> <td></td> <td></td> <td>1.63</td>		Asparagus racemosus	27.77						1.63
24 Zehmeria infidea 16.66 0.40 2.77 0.51 0.24 0.45 1 25 Combretum roxhunghii 11.11 0.26 2.77 0.51 0.20 0.38 1 26 Murraya koenigii 11.11 0.26 2.77 0.51 0.06 0.111 1 28 Phyllanthus reticulatus 11.11 0.26 2.77 0.51 0.06 0.111 1 29 Cryptoleysis buchananii 11.11 0.26 2.77 0.51 0.06 0.111 0 30 Paederia foetidia 11.11 0.26 2.77 0.51 0.06 0.11 0 31 Pogostemon glaber 11.11 0.26 2.77 0.51 0.03 0.05 0 33 Bridelia retusa 5.55 0.13 1.38 0.25 0.00 0.38 0 34 Pavetta tomentosa 5.55 0.13 1.38 0.25 0.03 0.05 0 <td></td> <td></td> <td>16.66</td> <td></td> <td></td> <td></td> <td></td> <td></td> <td>1.51</td>			16.66						1.51
24 Zehmeria indica 16.66 0.40 2.77 0.51 0.24 0.45 1. 25 Combretum roxhurghii 11.11 0.26 2.77 0.51 0.20 0.38 1. 26 Murraya koenigii 11.11 0.26 2.77 0.51 0.13 0.24 0.45 1. 28 Piylianthus reticulatus 11.11 0.26 1.38 0.51 0.20 0.38 0. 30 Pacekria foetidia 11.11 0.26 2.77 0.51 0.06 0.11 0. 31 Pogostemon glaber 11.11 0.26 2.77 0.51 0.03 0.05 0. 32 Sida cordata 11.11 0.26 2.77 0.51 0.03 0.05 0. 34 Paretita foremotosa 5.55 0.13 1.38 0.25 0.00 0.11 0. 35 Urena lobata 11.11 0.26 2.77 0.51 0.33 0.05									1.43
26 Murraya koenigii 11.11 0.26 2.77 0.51 0.20 0.38 11 27 Desmodium laxiflorum 16.66 0.40 2.77 0.51 0.06 0.11 11 28 Phyllonthus reticulatus 11.11 0.26 2.77 0.51 0.13 0.20 0.38 0 00 Pacederia foetida 11.11 0.26 2.77 0.51 0.06 0.11 0 30 Pacederia foetida 11.11 0.26 2.77 0.51 0.03 0.05 0 31 Protecta condata 11.11 0.26 2.77 0.51 0.03 0.05 0 33 Bridelia retusa 5.55 0.13 1.38 0.25 0.20 0.38 0 34 Pacetta tomentosa 5.55 0.13 1.38 0.25 0.03 0.05 0 35 Urena lobata 11.11 0.26 2.77 0.51 0.03 0.05 0 <td></td> <td></td> <td>16.66</td> <td></td> <td></td> <td>0.51</td> <td>0.24</td> <td>0.45</td> <td>1.36</td>			16.66			0.51	0.24	0.45	1.36
22 Desmodium lacifforum 16.66 0.40 2.77 0.51 0.03 0.11 1 28 Phyllanthus reticulatus 11.11 0.26 2.77 0.51 0.13 0.24 1. 29 Cryptolepsis buchananii 11.11 0.26 2.77 0.51 0.06 0.11 0. 30 Paederia foetidia 11.11 0.26 2.77 0.51 0.06 0.11 0. 31 Progestemon glaber 11.11 0.26 2.77 0.51 0.06 0.11 0. 33 Bridelia retusa 5.55 0.13 1.38 0.25 0.20 0.38 0.05 0. 34 Pavetta tomentosa 5.55 0.13 1.38 0.25 0.06 0.11 0.05 0. 35 0.13 1.38 0.25 0.03 0.05 0.0 0.05 0.0 0.05 0.0 0.05 0.0 0.03 0.05 0.0 0.05 0.0	25	Combretum roxburghii	11.11	0.26		0.51	0.24	0.45	1.23
28 Phyllamthus reticulatus 11.11 0.26 2.77 0.51 0.13 0.24 1 29 Cryptolepsis buchananii 11.11 0.26 1.38 0.51 0.20 0.38 0.0 30 Paederia fortila 11.11 0.26 2.77 0.51 0.06 0.11 0.0 31 Progostemon glaber 11.11 0.26 2.77 0.51 0.03 0.05 0.03 32 Sida cordata 11.11 0.26 2.77 0.51 0.03 0.05 0.03 34 Pavetta tomentoxa 5.55 0.13 1.38 0.25 0.06 0.11 0.0 35 Urena lobata 11.11 0.26 2.77 0.51 0.03 0.05 0.0 36 Aylosoma controversum 11.11 0.26 2.77 0.51 0.03 0.05 0.0 0.0 0.05 0.0 0.05 0.0 0.05 0.0 0.05 0.0 0.05 <t< td=""><td>26</td><td></td><td>11.11</td><td></td><td>2.77</td><td>0.51</td><td>0.20</td><td>0.38</td><td>1.16</td></t<>	26		11.11		2.77	0.51	0.20	0.38	1.16
28 Phyllamhus reticulatus 11.11 0.26 2.77 0.51 0.13 0.24 1 29 Cryptolepsis buchananii 11.11 0.26 1.38 0.51 0.20 0.38 0.0 30 Paederia fortila 11.11 0.26 2.77 0.51 0.06 0.11 0.0 31 Progostemon glaber 11.11 0.26 2.77 0.51 0.03 0.05 0.03 32 Sida cordata 11.11 0.26 2.77 0.51 0.03 0.05 0.03 34 Pavetta tomentosa 5.55 0.13 1.38 0.25 0.06 0.11 0 35 Urena lobata 11.11 0.26 2.77 0.51 0.03 0.05 0 36 Aylosoma controversum 11.11 0.26 2.77 0.51 0.03 0.05 0 0 0 0 0 0.55 0.13 1.38 0.25 0.03 0.05 0	27	Desmodium laxiflorum	16.66				0.06	0.11	1.02
29 Cryptolepsis buchananii 11.11 0.26 1.38 0.51 0.20 0.38 0 30 Paederia foetidia 11.11 0.26 2.77 0.51 0.06 0.11 0 31 Progostemon glaber 11.11 0.26 2.77 0.51 0.06 0.11 0 32 Sida cordata 11.11 0.26 2.77 0.51 0.03 0.05 0 34 Pavetta tomentosa 5.55 0.13 1.38 0.25 0.20 0.38 0 35 Urena lobata 11.11 0.26 1.38 0.25 0.06 0.11 0 36 Xylosoma controversum 11.11 0.26 1.38 0.25 0.03 0.05 0 0 0 0.5 0 0.3 0.05 0 0 0 0 0.3 0.05 0 0 0.05 0 0 0.5 0 0.3 0.05 0 0 0	28	Phyllanthus reticulatus	11.11		2.77	0.51	0.13	0.24	1.02
30 Priederia foetidia 11.11 0.26 2.77 0.51 0.06 0.11 0 31 Progostemon glaber 11.11 0.26 2.77 0.51 0.06 0.11 0 32 Sida cordata 11.11 0.26 2.77 0.51 0.03 0.05 0 33 Bridelia retusa 5.55 0.13 1.38 0.25 0.20 0.38 0 34 Prevetta tomentosa 5.55 0.13 1.38 0.25 0.06 0.11 0 36 Virena lobata 11.11 0.26 2.77 0.51 0.03 0.05 0 37 Cissampelos pareira 5.55 0.13 1.38 0.25 0.03 0.05 0 38 Boehmeria macrophylla 5.55 0.13 1.38 0.25 0.03 0.05 0 41 Reissantia arborea 5.55 0.13 1.38 0.25 0.03 0.05 0	29	Cryptolepsis buchananii	11.11		1.38	0.51	0.20	0.38	0.90
31 Pogostemio glaber 11.11 0.26 2.77 0.51 0.06 0.11 0 32 Sida cordata 11.11 0.26 2.77 0.51 0.03 0.05 0 33 Bridelia retusa 5.55 0.13 1.38 0.25 0.20 0.38 0 34 Pavetta tomentosa 5.55 0.13 1.38 0.25 0.06 0.11 0 36 Xylosoma controversum 11.11 0.26 2.77 0.51 0.03 0.05 0 37 Cissampelos pareira 5.55 0.13 1.38 0.25 0.03 0.05 0 38 Boehmeria macrophylla 5.55 0.13 1.38 0.25 0.03 0.05 0 40 Desmodium gangeticum 5.55 0.13 1.38 0.25 0.03 0.05 0 41 Thespsia lampas 5.55 0.13 1.38 0.25 0.03 0.05 0	30		11.11		2.77	0.51		0.11	0.89
32Side cordata11.110.262.770.510.030.050.033Bridelia retusa5.550.131.380.250.200.380.034Pevetta tomentosa5.550.131.380.250.060.110.035Urena lobata11.110.262.770.510.030.050.036Xylosoma controversum11.110.262.770.510.030.050.037Cissampelos pareira5.550.131.380.250.030.050.038Boehmeria macrophylla5.550.131.380.250.030.050.039Butea minor5.550.131.380.250.030.050.040Desmodium gangeticum5.550.131.380.250.030.050.041Reissantia arborea5.550.131.380.250.030.050.042Spatholohus parviflorus5.550.131.380.250.030.050.043Tadehagi triquertrum5.550.131.380.250.030.050.044Thesposita lampas5.450.131.380.250.030.050.045Shorea robusta744.4417.9852.779.799.1617.554546Terminalia alata266.666.4436.116.703.616.91 <td< td=""><td>31</td><td></td><td>11.11</td><td></td><td></td><td>0.51</td><td>0.06</td><td>0.11</td><td>0.89</td></td<>	31		11.11			0.51	0.06	0.11	0.89
$ \begin{array}{ c c c c c c c c c c c c c c c c c c c$	32		11.11					0.05	0.83
$ \begin{array}{c c c c c c c c c c c c c c c c c c c $		Bridelia retusa	5.55			0.25	0.20	0.38	0.77
35 Urena lobata 11.11 0.26 1.38 0.25 0.06 0.11 0.0 36 Xylosoma controversum 11.11 0.26 2.77 0.51 0.03 0.05 0.0 37 Cissampelos pareira 5.55 0.13 1.38 0.25 0.06 0.11 0.0 38 Boehmeria macrophylla 5.55 0.13 1.38 0.25 0.03 0.05 0.0 40 Desmodium gangeticum 5.55 0.13 1.38 0.25 0.03 0.05 0.0 41 Reissantia arborea 5.55 0.13 1.38 0.25 0.03 0.05 0.0 42 Spatholobus parviforus 5.55 0.13 1.38 0.25 0.03 0.05 0.0 44 Thespesia lampas 5.55 0.13 1.38 0.25 0.03 0.05 0.0 44 Thespesia lampas 5.55 0.13 1.38 0.25 0.03 0.05 0.0 <td></td> <td>Pavetta tomentosa</td> <td>5.55</td> <td></td> <td></td> <td></td> <td></td> <td>0.38</td> <td>0.77</td>		Pavetta tomentosa	5.55					0.38	0.77
$ \begin{array}{ c c c c c c c c c c c c c c c c c c c$	35	Urena lobata	11.11		1.38		0.06	0.11	0.63
$ \begin{array}{ c c c c c c c c c c c c c c c c c c c$		Xylosoma controversum	11.11				0.03	0.05	0.57
38 Boehmeria macrophylla 5.55 0.13 1.38 0.25 0.03 0.05 0.0 39 Butea minor 5.55 0.13 1.38 0.25 0.03 0.05 0.0 40 Desmodium gangeticum 5.55 0.13 1.38 0.25 0.03 0.05 0.0 41 Reissantia arborea 5.55 0.13 1.38 0.25 0.03 0.05 0.0 42 Spatholobus parvillorus 5.55 0.13 1.38 0.25 0.03 0.05 0.0 43 Tadehagi triquertrum 5.55 0.13 1.38 0.25 0.03 0.05 0.0 44 Thespesia lampas 5.55 0.13 1.38 0.25 0.03 0.05 0.0 45 Shorea robusta 744.44 17.98 52.77 9.79 9.16 17.55 45 46 Terminalia alata 266.66 6.44 36.11 6.70 3.61 691 20									0.5
$ \begin{array}{ c c c c c c c c c c c c c c c c c c c$									0.44
40 Desmodium gangeticum 5.55 0.13 1.38 0.25 0.03 0.05 0.03 41 Reissantia arborea 5.55 0.13 1.38 0.25 0.03 0.05 0.03 42 Spatholobus parviflorus 5.55 0.13 1.38 0.25 0.03 0.05 0.03 43 Tadehagi triquertrum 5.55 0.13 1.38 0.25 0.03 0.05 0.03 44 Thespesia lampas 5.55 0.13 1.38 0.25 0.03 0.05 0.03 45 Shorea robusta Tere Sapling Tree Sapling Tree Sapling Tree Sapling Tree Sapling 45 Shorea robusta 744.44 1.798 52.77 9.79 9.16 17.55 45 46 Terminalia alata 266.66 6.44 36.11 6.70 3.61 6.91 20 47 Buchanania latifolia 100 2.41 15.29 2.83 1.90 3.64 8 <td></td> <td></td> <td></td> <td></td> <td></td> <td></td> <td></td> <td></td> <td>0.44</td>									0.44
41 Reissantia arborea 5.55 0.13 1.38 0.25 0.03 0.05 0.03 42 Spatholobus parviflorus 5.55 0.13 1.38 0.25 0.03 0.05 0.03 43 Tadehagi triquertrum 5.55 0.13 1.38 0.25 0.03 0.05 0.03 44 Thespesia lampas 5.55 0.13 1.38 0.25 0.03 0.05 0.05 45 Shorea robusta 744.44 17.98 52.77 9.79 9.16 17.55 45 46 Terminalia alata 266.66 6.44 36.11 6.70 3.61 6.91 20 47 Buchanania latifolia 100 2.41 15.29 2.83 1.90 3.64 8 48 Diospyros tomentosa 44.44 1.07 9.72 1.80 0.41 0.78 2.2 50 Mallotus philipinensis 22.22 0.53 5.55 1.03 0.10 0.19									0.44
42 Spatholobus parviflorus 5.55 0.13 1.38 0.25 0.03 0.05 0.03 43 Tadehagi triquertrum 5.55 0.13 1.38 0.25 0.03 0.05 0.03 44 Thespesia lampas 5.55 0.13 1.38 0.25 0.03 0.05 0.03 44 Thespesia lampas 744.44 17.98 52.77 9.79 9.16 17.55 45 46 Terminalia alata 266.66 6.44 36.11 6.70 3.61 6.91 20 47 Buchanania latifolia 100 2.41 15.29 2.83 1.90 3.64 8 48 Diospyros tomentosa 44.44 1.07 9.72 1.80 0.41 0.78 2.2 50 Mallotus philippinensis 22.22 0.53 5.55 1.03 0.41 0.78 2.2 51 Semecarpus anacardium 16.66 0.40 4.16 0.77 0.45 0.68		0.0							0.44
43 Tadehagi triquerirum 5.55 0.13 1.38 0.25 0.03 0.05 0.03 44 Thespesia lampas 5.55 0.13 1.38 0.25 0.03 0.05 0.05 45 Shorea robusta Tree Sapling Tree Sapling 744.44 17.98 52.77 9.79 9.16 17.55 45 46 Terminalia alata 266.66 6.44 36.11 6.70 3.61 6.91 20 47 Buchanania latifolia 100 2.41 15.29 2.83 1.90 3.64 8 48 Diospyros tomentosa 44.44 1.07 9.72 1.80 0.41 0.78 3 49 Wendlandia coriacea 16.66 0.40 4.16 0.77 0.43 0.68 11 51 Semecarpus anacardium 16.66 0.40 4.16 0.77 0.45 0.68 11 52 Bauhinia purpurea 22.22 0.53 5.55 1.03									0.44
44 Thespesia lampas 5.55 0.13 1.38 0.25 0.03 0.05 0.05 Tree Sapling 45 Shorea robusta 744.44 17.98 52.77 9.79 9.16 17.55 45 46 Terminalia alata 266.66 6.44 36.11 6.70 3.61 6.91 20 47 Buchanania latifolia 100 2.41 15.29 2.83 1.90 3.64 8 48 Diospyros tomentosa 44.44 1.07 9.72 1.80 0.41 0.78 3.3 49 Wendlandia coriacea 16.66 0.40 4.16 0.77 0.83 1.59 2. 50 Mallotus philippinensis 22.22 0.53 5.55 1.03 0.10 0.19 1. 52 Bauhinia purpurea 22.22 0.53 5.55 1.03 0.10 0.19 1. 54 Desmodium oojeinense 16.66 0.40 4.16 0.77 <td></td> <td></td> <td></td> <td></td> <td></td> <td></td> <td></td> <td></td> <td>0.44</td>									0.44
Tree Sapling 45 Shorea robusta 744.44 17.98 52.77 9.79 9.16 17.55 45 46 Terminalia alata 266.66 6.44 36.11 6.70 3.61 6.91 20 47 Buchanania latifolia 100 2.41 15.29 2.83 1.90 3.64 88 Diospyros tomentosa 44.44 1.07 9.72 1.80 0.41 0.78 3 49 Wendlandia coriacea 16.66 0.40 4.16 0.77 0.83 1.59 2. 50 Mallotus philippinensis 22.22 0.53 5.55 1.03 0.41 0.78 3. 51 Semecarpus anacardium 16.66 0.40 4.16 0.77 0.45 0.68 1. 52 Bauhinia purpurea 22.22 0.53 5.55 1.03 0.10 0.19 1. 54 Desmodium oojeinense 16.66 0.40 2.77 0.51 0.			1						0.44
45Shorea robusta744.4417.98 52.77 9.79 9.16 17.55 455 46Terminalia alata266.66 6.44 36.11 6.70 3.61 6.91 200 47Buchanania latifolia100 2.41 15.29 2.83 1.90 3.64 $8.$ 48Diospyros tomentosa 44.44 1.07 9.72 1.80 0.41 0.78 $3.$ 49Wendlandia coriacea 16.66 0.40 4.16 0.77 0.83 1.59 $2.$ 50Mallotus philippinensis 22.22 0.53 5.55 1.03 0.41 0.78 $3.$ 51Semecarpus anacardium 16.66 0.40 4.16 0.77 0.45 0.68 $1.$ 52Bauhinia purpurea 22.22 0.53 5.55 1.03 0.10 0.19 $1.$ 53Adina cordifolia 16.66 0.40 4.16 0.77 0.24 0.45 $1.$ 54Desmodium ogieinense 16.66 0.40 2.77 0.51 0.27 0.51 $1.$ 55Miliusa tomentosa 16.66 0.40 2.77 0.51 0.24 0.45 $1.$ 55Miliusa tomentosa 16.66 0.40 4.16 0.77 0.10 0.19 $1.$ 56Aegle marmelos 16.66 0.40 2.77 0.51 0.27 0.51 $1.$ 57Phyllanthus emblica 16.66 0.40 <t< td=""><td></td><td></td><td></td><td></td><td></td><td></td><td></td><td></td><td></td></t<>									
46Terminalia alata 266.66 6.44 36.11 6.70 3.61 6.91 200 47 Buchanania latifolia 100 2.41 15.29 2.83 1.90 3.64 8.64 48 Diospyros tomentosa 44.44 1.07 9.72 1.80 0.41 0.78 3.64 49 Wendlandia coriacea 16.66 0.40 4.16 0.77 0.83 1.59 2.222 50 Mallotus philippinensis 22.22 0.53 5.55 1.03 0.41 0.78 2.222 51 Semecarpus anacardium 16.66 0.40 4.16 0.77 0.45 0.68 1.668 52 Bauhinia purpurea 22.22 0.53 5.55 1.03 0.10 0.19 1.666 53 Adina cordifolia 16.66 0.40 4.16 0.77 0.24 0.45 1.666 54 Desmodium oojeinense 16.66 0.40 2.77 0.51 0.27 0.51 1.666 55 Miliusa tomentosa 16.66 0.40 4.16 0.77 0.10 0.19 1.666 57 Phyllanthus emblica 16.66 0.40 4.16 0.77 0.51 0.27 0.51 1.666 56 Cornus oblonga 11.11 0.26 2.77 0.51 0.10 0.19 0.66 60 Dalbergia latifolia 11.11 0.26 2.77 0.51 0.10 0.19 0.62 <td>45</td> <td>Shorea robusta</td> <td></td> <td></td> <td>52.77</td> <td>9.79</td> <td>9.16</td> <td>17.55</td> <td>45.33</td>	45	Shorea robusta			52.77	9.79	9.16	17.55	45.33
47Buchanania latifolia1002.4115.292.831.903.648.48Diospyros tomentosa44.441.079.721.800.410.783.49Wendlandia coriacea16.660.404.160.770.831.592.50Mallotus philippinensis22.220.535.551.030.410.782.51Semecarpus anacardium16.660.404.160.770.450.681.52Bauhinia purpurea22.220.535.551.030.100.191.53Adina cordifolia16.660.404.160.770.240.451.54Desmodium ojeinense16.660.402.770.510.270.511.55Miliusa tomentosa16.660.404.160.770.100.191.56Aegle marmelos16.660.404.160.770.100.191.57Phyllanthus emblica16.660.404.160.770.100.191.58Cornus oblonga11.110.262.770.510.270.511.59Cassia fistula11.110.262.770.510.100.190.61Schleichera oleosa11.110.262.770.510.100.962Holarhena pubescens5.550.131.380.250.200.380. <td></td> <td></td> <td>1</td> <td></td> <td></td> <td></td> <td></td> <td></td> <td>20.05</td>			1						20.05
48 Diospyros tomentosa 44.44 1.07 9.72 1.80 0.41 0.78 3. 49 Wendlandia coriacea 16.66 0.40 4.16 0.77 0.83 1.59 2. 50 Mallotus philippinensis 22.22 0.53 5.55 1.03 0.41 0.78 2. 51 Semecarpus anacardium 16.66 0.40 4.16 0.77 0.45 0.68 1. 52 Bauhinia purpurea 22.22 0.53 5.55 1.03 0.10 0.19 1. 53 Adina cordifolia 16.66 0.40 4.16 0.77 0.24 0.45 1. 54 Desmodium oojeinense 16.66 0.40 2.77 0.51 0.27 0.51 1. 55 Miliusa tomentosa 16.66 0.40 2.77 0.51 0.24 0.45 1. 56 Age marmelos 16.66 0.40 2.77 0.51 0.27 0.51 1. 57 Phyllanthus emblica 16.66 0.40 4.16 0.77									8.89
49Wendlandia coriacea16.660.404.160.770.831.592.50Mallotus philippinensis22.220.535.551.030.410.782.51Semecarpus anacardium16.660.404.160.770.450.681.52Bauhinia purpurea22.220.535.551.030.100.191.53Adina cordifolia16.660.404.160.770.240.451.54Desmodium oojeinense16.660.402.770.510.270.511.55Milusa tomentosa16.660.402.770.510.240.451.56Aegle marmelos16.660.402.770.510.240.451.57Phyllanthus emblica16.660.402.770.510.240.451.58Cornus oblonga11.110.262.770.510.270.511.59Casia fistula11.110.262.770.510.100.190.60Dalbergia latifolia11.110.262.770.510.030.050.62Holarhena pubescens5.550.131.380.250.200.380.63Lagerstroemia parviflora5.550.131.380.250.030.050.44									3.65
50Mallotus philippinensis22.220.535.551.030.410.782.251Semecarpus anacardium16.660.404.160.770.450.681.152Bauhinia purpurea22.220.535.551.030.100.191.153Adina cordifolia16.660.404.160.770.240.451.154Desmodium oojeinense16.660.402.770.510.270.511.155Miliusa tomentosa16.660.402.770.510.240.451.156Aegle marmelos16.660.402.770.510.240.451.157Phyllanthus emblica16.660.404.160.770.100.191.158Cornus oblonga11.110.262.770.510.270.511.460Dalbergia latifolia11.110.262.770.510.100.190.661Schleichera oleosa11.110.262.770.510.030.050.062Holarhena pubescens5.550.131.380.250.200.380.663Lagerstroemia parviflora5.550.131.380.250.030.050.44									2.76
51 Semecarpus anacardium 16.66 0.40 4.16 0.77 0.45 0.68 1. 52 Bauhinia purpurea 22.22 0.53 5.55 1.03 0.10 0.19 1. 53 Adina cordifolia 16.66 0.40 4.16 0.77 0.24 0.45 1. 54 Desmodium oojeinense 16.66 0.40 2.77 0.51 0.27 0.51 1. 55 Miliusa tomentosa 16.66 0.40 2.77 0.51 0.24 0.45 1. 56 Aegle marmelos 16.66 0.40 2.77 0.51 0.24 0.45 1. 57 Phyllanthus emblica 16.66 0.40 4.16 0.77 0.10 0.19 1. 58 Cornus oblonga 11.11 0.26 2.77 0.51 0.27 0.51 1. 59 Cassia fistula 11.11 0.26 2.77 0.51 0.10 0.19 0. 60 Dalbergia latifolia 11.11 0.26 2.77 0.51 0									2.34
52 Bauhinia purpurea 22.22 0.53 5.55 1.03 0.10 0.19 1. 53 Adina cordifolia 16.66 0.40 4.16 0.77 0.24 0.45 1. 54 Desmodium oojeinense 16.66 0.40 2.77 0.51 0.27 0.51 1. 55 Miliusa tomentosa 16.66 0.40 2.77 0.51 0.24 0.45 1. 56 Aegle marmelos 16.66 0.40 2.77 0.51 0.24 0.45 1. 57 Phyllanthus emblica 16.66 0.40 4.16 0.77 0.10 0.19 1. 58 Cornus oblonga 11.11 0.26 2.77 0.51 0.27 0.51 1. 59 Cassia fistula 11.11 0.26 2.77 0.51 0.10 0.19 0. 60 Dalbergia latifolia 11.11 0.26 2.77 0.51 0.03 0.05 0.									1.85
53 Adina cordifolia 16.66 0.40 4.16 0.77 0.24 0.45 1. 54 Desmodium oojeinense 16.66 0.40 2.77 0.51 0.27 0.51 1. 55 Miliusa tomentosa 16.66 0.40 4.16 0.77 0.10 0.19 1. 56 Aegle marmelos 16.66 0.40 2.77 0.51 0.24 0.45 1. 57 Phyllanthus emblica 16.66 0.40 4.16 0.77 0.10 0.19 1. 58 Cornus oblonga 11.11 0.26 2.77 0.51 0.27 0.51 1. 59 Cassia fistula 11.11 0.26 2.77 0.51 0.10 0.19 0. 60 Dalbergia latifolia 11.11 0.26 2.77 0.51 0.10 0.19 0. 61 Schleichera oleosa 11.11 0.26 2.77 0.51 0.03 0.05 0. 62 Holarhena pubescens 5.55 0.13 1.38 0.25 0.2									1.75
54Desmodium oojeinense16.660.402.770.510.270.511.5755Miliusa tomentosa16.660.404.160.770.100.191.5756Aegle marmelos16.660.402.770.510.240.451.5757Phyllanthus emblica16.660.404.160.770.100.191.5858Cornus oblonga11.110.262.770.510.270.511.5959Cassia fistula11.110.262.770.510.100.190.6060Dalbergia latifolia11.110.262.770.510.100.190.6061Schleichera oleosa11.110.262.770.510.030.050.6062Holarhena pubescens5.550.131.380.250.200.380.6663Lagerstroemia parviflora5.550.131.380.250.030.050.44									1.62
55Miliusa tomentosa16.660.404.160.770.100.191.56Aegle marmelos16.660.402.770.510.240.451.57Phyllanthus emblica16.660.404.160.770.100.191.58Cornus oblonga11.110.262.770.510.270.511.59Cassia fistula11.110.262.770.510.100.190.60Dalbergia latifolia11.110.262.770.510.100.190.61Schleichera oleosa11.110.262.770.510.030.050.62Holarhena pubescens5.550.131.380.250.200.380.63Lagerstroemia parviflora5.550.131.380.250.030.050.44									1.52
56Aegle marmelos16.660.402.770.510.240.451.57Phyllanthus emblica16.660.404.160.770.100.191.58Cornus oblonga11.110.262.770.510.270.511.59Cassia fistula11.110.262.770.510.100.190.60Dalbergia latifolia11.110.262.770.510.100.190.61Schleichera oleosa11.110.262.770.510.030.050.62Holarhena pubescens5.550.131.380.250.200.380.63Lagerstroemia parviflora5.550.131.380.250.030.050.44									1.36
57 Phyllanthus emblica 16.66 0.40 4.16 0.77 0.10 0.19 1. 58 Cornus oblonga 11.11 0.26 2.77 0.51 0.27 0.51 1. 59 Cassia fistula 11.11 0.26 2.77 0.51 0.10 0.19 0. 60 Dalbergia latifolia 11.11 0.26 2.77 0.51 0.10 0.19 0. 61 Schleichera oleosa 11.11 0.26 2.77 0.51 0.10 0.19 0. 62 Holarhena pubescens 5.55 0.13 1.38 0.25 0.20 0.38 0. 63 Lagerstroemia parviflora 5.55 0.13 1.38 0.25 0.03 0.05 0.44									1.36
58 Cornus oblonga 11.11 0.26 2.77 0.51 0.27 0.51 1.57 59 Cassia fistula 11.11 0.26 2.77 0.51 0.10 0.19 0.0 60 Dalbergia latifolia 11.11 0.26 2.77 0.51 0.10 0.19 0.0 61 Schleichera oleosa 11.11 0.26 2.77 0.51 0.10 0.19 0.0 62 Holarhena pubescens 5.55 0.13 1.38 0.25 0.20 0.38 0.0 63 Lagerstroemia parviflora 5.55 0.13 1.38 0.25 0.03 0.05 0.4 64 Anogeissus latifolia 5.55 0.13 1.38 0.25 0.03 0.05 0.44									1.36
59Cassia fistula11.110.262.770.510.100.190.060Dalbergia latifolia11.110.262.770.510.100.190.061Schleichera oleosa11.110.262.770.510.030.050.062Holarhena pubescens5.550.131.380.250.200.380.063Lagerstroemia parviflora5.550.131.380.250.200.380.064Anogeissus latifolia5.550.131.380.250.030.050.44									1.29
60Dalbergia latifolia11.110.262.770.510.100.190.061Schleichera oleosa11.110.262.770.510.030.050.062Holarhena pubescens5.550.131.380.250.200.380.063Lagerstroemia parviflora5.550.131.380.250.200.380.064Anogeissus latifolia5.550.131.380.250.030.050.44									0.97
61Schleichera oleosa11.110.262.770.510.030.050.0362Holarhena pubescens5.550.131.380.250.200.380.0563Lagerstroemia parviflora5.550.131.380.250.200.380.0564Anogeissus latifolia5.550.131.380.250.030.050.44									0.97
62 Holarhena pubescens 5.55 0.13 1.38 0.25 0.20 0.38 0.0 63 Lagerstroemia parviflora 5.55 0.13 1.38 0.25 0.20 0.38 0.0 64 Anogeissus latifolia 5.55 0.13 1.38 0.25 0.03 0.05 0.44									0.83
63 Lagerstroemia parviflora 5.55 0.13 1.38 0.25 0.20 0.38 0.4 64 Anogeissus latifolia 5.55 0.13 1.38 0.25 0.03 0.05 0.44									0.85
64 Anogeissus latifolia 5.55 0.13 1.38 0.25 0.03 0.05 0.44									0.77
Total 4138.63 00.00 538.48 00.00 85.27 00.06 200.94	Total	pare Serono ranyonu	4138.63	99.99	538.48	99.90	85.27	99.96	299.85

SN	Name of the species	D	RD	F	RF	С	RC	IVI
511	Func of the species	(pl/m ²)	(%)	(%)	(%)	(%)	(%)	
		2.02	Herbs			1.0.1		
1	Carex cruciata	3.02	27.87	56.25	14.31	4.94	11.08	53.27
2	Eranthemum cilatum	1.79	16.49	50	12.72	7.29	16.35	45.56
3	Cymbopogon pendulus	0.88	8.11	28.47	7.24	8.83	19.80	35.17
4	Eulaliopsis binnata	0.36	3.32	12.5	3.18	3.24	7.26	13.77
5	Curculigo orchioides	0.40	3.77	18.75	4.77	1.57	3.52	12.06
6	Capillipediuna assimilis	0.20	1.85	6.25	1.59	1.26	2.82	6.27
7	Heteropogon contortus	0.22	2.04	7.63	1.94	0.88	1.97	5.96
8	Globba racemosa	0.13	1.27	5.55	1.41	0.36	0.80	3.49
9	Eragrostis tenella	0.13	1.27	5.55	1.41	0.24	0.53	3.22
10	Adiantum philipense	0.13	1.21	4.16	1.18	0.12	0.26	2.67
11	Rungia parviflora	0.13	1.21	2.77	0.70	0.22	0.49	2.41
12	Lygodium flexuosum	0.06	0.63	5.55	1.41	0.13	0.29	2.34
13	Chlorophytum neplense	0.04	0.44	3.47	0.88	0.19	0.42	1.75
14	Dioscorea hispida	0.04	0.38	4.16	1.18	0.08	0.17	1.75
15	Curcuma aromatica	0.03	0.31	2.77	0.70	0.22	0.49	1.51
16	Arisaema tortuosum	0.0002	0.001	2.08	0.52	0.31	0.69	1.22
17	Chrysopogon aciculatus	0.06	0.63	1.38	0.35	0.02	0.04	1.03
18	Colocassia fallax	0.04	0.38	2.08	0.52	0.05	0.11	1.02
19	Costus speciosus	0.01	0.12	1.38	0.35	0.20	0.44	0.92
20	Begonia picta	0.0002	0.002	2.08	0.52	0.13	0.29	0.82
21	Oxalis corniculata	0.03	0.31	1.38	0.35	0.03	0.06	0.73
22	Commelina benghalensis	0.02	0.25	1.38	0.35	0.03	0.06	0.67
23	Discorea bulbifera	0.02	0.19	1.38	0.35	0.05	0.11	0.65
24	Ageratum conyzoides	0.02	0.19	1.38	0.35	0.03	0.06	0.60
25	Imperata cylindrica	0.02	0.19	0.69	0.17	0.10	0.22	0.59
26	Dumosia villosa	0.01	0.12	0.69	0.17	0.10	0.22	0.52
27	Saccharum spontaneum	0.006	0.06	0.69	0.17	0.10	0.22	0.46
28	Arundinella nepalensis	0.01	0.12	0.69	0.17	0.01	0.02	0.32
29	Cheilanthus bicolor	0.01	0.12	0.69	0.17	0.01	0.02	0.32
30	Euphorbia parviflora	0.01	0.12	0.69	0.17	0.01	0.02	0.32
31	Clerodendrum indicum	0.006	0.06	0.69	0.17	0.01	0.02	0.26
32	Holmskioldia sanguinea	0.006	0.06	0.69	0.17	0.01	0.02	0.26
			ubs Seedling					
33	Bauhinia vahlii	0.06	0.63	13.88	3.53	0.22	0.49	4.66
34	Xeromphis spinosa	0.08	0.76	6.25	1.59	0.32	0.71	3.07
35	Woodfordia fruticosa	0.05	0.51	4.16	1.18	0.24	0.53	2.23
36	Millettia extensa	0.03	0.31	3.47	0.88	0.15	0.33	1.53
37	Leea macrophylla	0.020	0.19	2.08	0.52	0.05	0.11	0.83
38	Antidesma acumintum	0.020	0.19	1.38	0.35	0.03	0.06	0.60
		Tr	ees Seedling					
39	Shorea robusta	1.52	14.00	63.88	16.26	6.92	15.52	45.78
41	Terminalia alata	0.97	9.01	53.47	13.61	5	11.21	33.83
42	Buchanania latifolia	0.05	0.51	5.55	1.41	0.48	1.07	2.99
43	Holarhena pubscens	0.06	0.57	4.86	1.23	0.22	0.49	2.30
	Total	10.86	100	392.85	100	44.58	99.91	299.91

Annex-5: Density (D, pl/m²), Relative Density (RD, %), Frequency (F %), Relative Frequency (RF, %), Coverage (C, %), Relative Coverage (RC, %) and Importance Value Index (IVI) of herb layer at SE slope

- Pokharel, R. 2003. An evaluation of the community forestry program in Kaski district of Nepal: A local perspective. Unpublished Ph.D. dissertation, Michigan State University, USA.
- Polunin O. and A. Stainton. 2000. Flowers of the Himalaya [fourth impression] New Delhi, (India): Oxford University Press. 545 p.
- Poudel, S. 2000. Comparative study of vegetation structure and soil characteristics in community and government managed forest in Udayapur district, Nepal. M.Sc. thesis. Central Department of Botany, Tribhuvan University, Kathmandu, Nepal. 63 p.
- Roder, W., G. Gratzer and K Wangdi. 2002. Cattle grazing in the conifer forests of Bhutan. *Mountain Research and Development* 22(4): 368-374.
- Saxena, A.K. and J.S. Singh. 1984. Tree population structure of certain Himalayan forest associations and implications concerning their future composition. *Vegetatis* 58: 61-69.

Saxena, A.K., S.P. Singh and J.S. Singh. 1984. Population structure of forests of Kumaun Himalaya: Implication for management, *Journal of Environmental Management* 19: 307-324.

- Shrestha, D.L. 2000. Present status of wood energy in Nepal. In: Woodfuel trade in Nepal. Proceeding of a national workshop; 1998 Aug. 25-28, Dhulikhel, Nepal. Bangkok (Thailand): Food and Agriculture Organization (FAO). Regional office for Asia and the Pacific. 15-21 p.
- Shrestha, R. 1997. Ecological study of natural and degraded forest in Chitrepani, Makwanpur district. Nepal. M.Sc. thesis. Central Department of Botany, Tribhuvan University, Kathmandu, Nepal. 113 p.
- Sigdel, E.R. 2004. *Community forestry for biodiversity conservation and poverty alleviation,* community forest bulletin no. 11, Kathmandu: Department of Forest, Community Forest Division, GoN, Nepal.

SN	Name of the species	D(pl/m²)	RD (%)	F (%)	RF (%)	C (%)	RC (%)	IVI
			Herbs	(70)	(70)	(70)	(70)	
1	Carex cruciata	2.34	21.72	47.91	13.00	5.39	11.53	46.26
2	Cymbopogon pendulus	1.13	10.50	33.33	9.04	9.44	20.20	39.75
3	Capillipediuna assimilis	1	9.28	16.66	4.52	4.02	8.60	23.40
4	Eulaliopsis binnata	0.42	3.93	19.44	5.27	4.61	9.86	19.07
5	Curculigo orchioides	0.52	4.83	27.08	7.34	2.37	5.07	17.25
6	Eranthemum cilatum	0.49	4.57	15.27	4.14	2.32	4.96	13.68
7	Rungia parviflora	0.17	1.69	5.55	1.50	0.69	1.47	4.59
8	Eragrostis tenella	0.21	1.99	6.94	1.88	0.17	0.36	4.24
9	Imperata cylindrica	0.18	1.67	4.16	1.12	0.53	1.13	3.93
10	Curcuma aromatica	0.07	1.70	6.94	1.88	0.62	1.32	3.91
11	Arundinella nepalensis	0.09	0.83	6.25	1.69	0.50	1.07	3.40
12	Chrysopogon acciculatus	0.14	1.35	2.77	0.75	0.24	0.51	2.61
13	Adiantum philipense	0.13	1.22	4.16	1.12	0.10	0.21	2.56
14	Cheilanthus bicolor	0.14	1.35	2.77	0.75	0.15	0.32	2.42
15	Globba racemosa	0.06	0.64	4.16	1.12	0.27	0.57	2.34
16	Heteropogon contortus	0.08	0.77	2.77	0.75	0.34	0.72	2.25
17	Geniasporum coloratum	0.05	0.51	3.47	0.94	.34	0.72	2.18
18	Colocassia fallax	0.04	0.45	4.16	1.12	0.10	0.21	1.79
19	Dioscorea hispida	0.04	0.38	4.16	1.12	0.12	0.25	1.77
20	Dioscorea bulbifera	0.07	0.70	2.77	0.75	0.06	0.12	1.58
21	Phyllanthus amarus	0.05	0.51	2.08	0.56	0.22	0.47	1.54
22	Sida cordifolia	0.04	0.45	2.08	0.56	0.05	0.10	1.12
23	Oxalis corniculata	0.02	0.25	1.38	0.37	0.20	0.42	1.05
24	Leea macrophylla	0.04	0.45	4.86	0.13	0.10	0.21	0.80
25	Ageratum conyzoides	0.02	0.25	1.38	0.37	0.03	0.06	0.69
26	Chlorophytum nepalense	0.01	0.12	1.38	0.37	0.03	0.06	0.56
27	Lygodium flexuosum	0.01	0.12	1.38	0.37	0.03	0.06	0.56
28	Commelina erecta	0.02	0.25	1.38	0.37	0.10	0.21	0.56
29	Cassia tora	0.01	0.12	0.69	0.18	0.10	0.21	0.52
30	Knoxia roxburghii	0.02	0.25	0.69	0.18	0.10	0.21	0.36
31	Dumosia villosa	0.006	0.06	0.69	0.18	0.01	0.02	0.27
32	Scoparia dulcis	0.006	0.06	0.69	0.18	0.01	0.02	0.27
			os Seedling					
33	Bauhinia vahlii	0.11	1.03	9.72	2.63	0.55	1.17	4.84
34	Xeromphis spinosa	0.09	0.83	7.6	2.06	0.36	0.77	3.67
35	Millettia extensa	0.03	0.32	3.47	0.94	0.26	0.55	1.81
			s Seedling					
36	Shorea robusta	2.47	23.01	86.80	23.55	10.65	22.79	69.36
37	Terminalia alata	2.29	2.12	13.88	3.76	0.83	1.77	7.66
38	Semecarpus anacardium	0.03	0.32	3.47	0.94	0.34	0.72	1.99
39	Schleichera oleosa	0.02	0.25	2.08	0.56	0.22	0.47	1.39
40	Buchanania latifolia	0.02	0.19	2.08	0.56	0.22	0.47	1.22
41	Holarhena pubscens	0.01	0.12	1.38	0.37	0.03	0.06	0.56
	Total	10.77	100	368.5	99.98	46.72	100	299.98

Annex-6: Density (D, pl/m²), Relative Density (RD, %), Frequency (F, %), Relative Frequency (RF, %), Coverage (C, %), Relative Coverage (RC, %) and Importance Value Index (IVI) of herb layer at SW slope

Simpson, E.H. 1949. Measurement of diversity. Nature 163: 688.

- Stainton, A. 1997. *Flowers of the Himalaya: A supplement*. New Delhi (India): Oxford University Press. 72p+128 plates
- Sundriyal, R.C. and E. Sharma. 1996. Anthropogenic Pressure on tree structure and biomass in the temperate forest of Mamlay Watershed in Sikkim. *Forest Ecology and Management* **81**: 113-123.
- Vetaas, O.R. 2000. The effect of environmental factors on the regeneration of *Quercus semecarpifolia* Sm. in central Himalaya,

Nepal. Plant Ecology 146: 137-144.

West, D.C., H.H. Shugart and J.W. Ranney. 1981. Population structure of forests over a large area. *Forest Science* **27**: 701-710.

- Whittaker, R.H. 1972. Evolution and Measurement of species diversity. *Taxon.* **21**:231-251.
- Zobel, D.B., P.K Jha, M.J. Behan and U.K.R. Yadav. 1987. *A Practical Manual for Ecology*, Ratna Book Distributors, Kathmandu, Nepal. 150 p.